

St. Paul District

Main Report

Bass Ponds, Marsh, and Wetland Habitat Rehabilitation and Enhancement Project Feasibility Report and Integrated Environmental Assessment



Upper Mississippi River Restoration Program

Minnesota River: Mile 15-21 St. Paul District Project Sponsor: U.S. Fish and Wildlife Service December 2018

EXECUTIVE SUMMARY

This Feasibility Study Report with Integrated Environmental Assessment investigates the feasibility of alternative measures to address problems and opportunities associated with the Bass Ponds, Marsh, and Wetland Habitat Restoration and Enhancement project, which is part of the Upper Mississippi River Restoration (UMRR) Program. The study area includes three lakes and a marsh, situated southwest of St. Paul, Minnesota adjacent to the Minnesota River.

The project lies within the Minnesota Valley National Wildlife Refuge, established by Congress to provide habitat for a large number of migratory waterfowl, fish, and other wildlife species threatened by commercial and industrial development in addition to public educational and recreational opportunities.

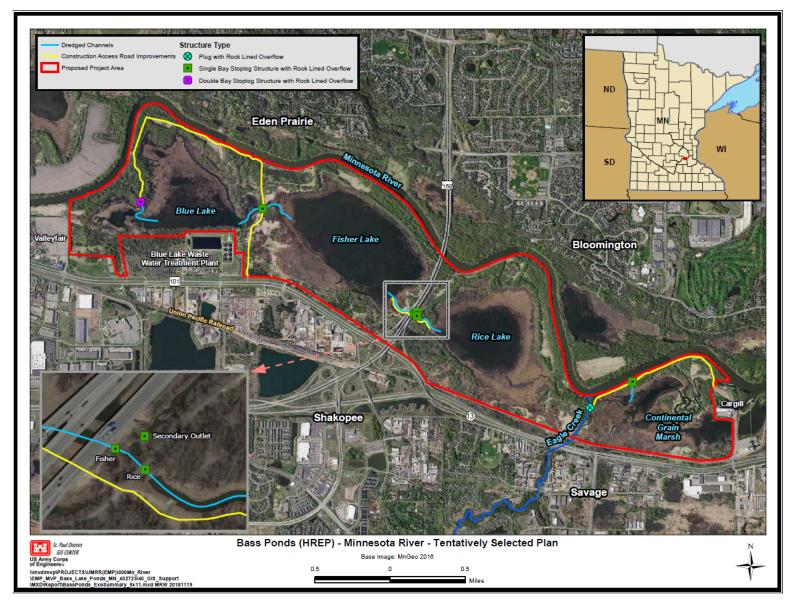
Changes in climate and land use have altered the hydrology of the study area. Currently the lakes, wetlands, and marshes experience prolonged full pool conditions with depths of 3-to-4 feet throughout the year. The lack of seasonal variability in water levels has resulted in a degraded habitat in the study area by reducing wetland habitat quality, aquatic plant diversity, and the availability of quality habitat for migratory waterbirds and waterfowl.

The objectives of the project are to:

- 1. Increase the diversity and percent cover of desirable emergent aquatic plant species.
- 2. Increase the diversity and percent cover of desirable submergent aquatic plant species.
- 3. Provide quality feeding and resting habitat for a wide variety of waterfowl and waterbirds with particular emphasis on fall migrating waterfowl.

The study team identified a variety of measures that could be taken to achieve project objectives, including water level management structures (single and double bay stoplog structures), earthen ditch plugs, access dredging, and rock-lined overflow channels. The measures were combined in various logical combinations to form alternative project plans.

The Tentatively Selected Plan, shown in Executive Figure 1, would partially restore the lake and marsh habitats by providing water level management capability to improve emergent and submergent aquatic vegetation, and the habitat for waterbirds. The stoplog structures would utilize a 5'x6' concrete bay design that would efficiently increase conveyance to allow for periodic drawdowns following periods when floodwaters have receded. The Tentatively Selected Plan addresses all project objectives and is 100% federally funded. The preliminary cost estimate is \$5.1 million, with a 283 average annual habitat unit gain, and a cost of \$772 per average annual habitat unit.



Executive Figure 1. Bass Ponds HREP - Tentatively Selected Plan

Executive Summary – Page 4 of 2

FEASIBILITY REPORT AND INTEGRATED ENVIRONMENTAL ASSESSMENT

BASS PONDS, MARSH, AND WETLAND HABITAT REHABILITATION AND ENHANCEMENT PROJECT

MINNESOTA RIVER

SCOTT COUNTY, MINNESOTA

Table of Contents

| 1 | Intr | oduc | stion | 1 |
|---|------|------|--|----|
| | 1.1 | Stu | dy Authority | 1 |
| | 1.2 | Stu | dy Purpose and Scope | 1 |
| | 1.3 | Age | ency Participants and Coordination | 1 |
| | 1.4 | Pro | ject Selection Process | 3 |
| | 1.4 | .1 | Eligibility Criteria | 3 |
| | 1.4 | .2 | Project Selection | 4 |
| | 1.5 | Stu | dy Area | 4 |
| | 1.5 | .1 | Interconnected Lakes and Marsh Complex | 4 |
| | 1.5 | .2 | Minnesota Valley National Wildlife Refuge | 5 |
| | 1.5 | .3 | Blue Lake Wastewater Treatment Plant | 5 |
| | 1.5 | .4 | Cargill West Grain Elevator and CHS Savage Terminal | 7 |
| | 1.5 | .5 | Flying Cloud Airport | 7 |
| | 1.5 | .6 | Neighboring Residential and Industrial Areas | 7 |
| | 1.6 | Exi | sting and Current Studies, Reports, and Water Resources Projects | 7 |
| | 1.6 | .1 | Rice Lake HREP | 7 |
| | 1.6 | .2 | Long Meadow Lake HREP | 7 |
| | 1.6 | .3 | Minnesota River Basin Interagency Study | 8 |
| | 1.6 | .4 | Valleyfair Wetland Mitigation | 8 |
| | 1.7 | Re | source Significance | 9 |
| | 1.7 | .1 | Institutional Recognition | 9 |
| | 1.7 | .2 | Public Recognition | 10 |
| | 1.7 | .3 | Technical Recognition | 10 |
| 2 | Pro | blen | 1 Identification | 11 |
| | 2.1 | Fac | ctors Influencing Habitat Change | 11 |

| | | 2.1. | 1 | Land Use Change | 11 |
|---|-----|------|-------|--|----|
| | | 2.1. | 2 | Climate Change | 14 |
| | | 2.1. | 3 | Altered Hydrology in Study Area | 14 |
| | | 2.1. | 4 | Water Management Infrastructure in the Study Area | 16 |
| | 2.2 | 2 | Prob | blem Summary and Interactions | 20 |
| | 2.3 | 3 | Esti | mated Future Without-Project Conditions | 21 |
| 3 | | Plar | n For | mulation | 21 |
| | 3. | 1 | Prob | plems and Opportunities | 21 |
| | 3.2 | 2 | Obje | ectives and Constraints | 22 |
| | 3.3 | 3 | Mar | agement Measures and Screening | 22 |
| | 3.4 | 4 | Forr | nulation of Alternatives | 25 |
| | | 3.4. | 1 | Drawdown Analysis for Blue-Fisher-Rice System | 25 |
| | | 3.4. | 2 | Drainage Analysis of Continental Grain Marsh | 28 |
| | | 3.4. | 3 | Final Array of Alternatives | 28 |
| | 3.5 | 5 | Eva | luation and Comparison of Alternatives | 29 |
| | | 3.5. | 1 | Environmental Benefit Analysis | 29 |
| | | 3.5. | 2 | Cost Effectiveness & Incremental Cost Analysis | 29 |
| | | 3.5. | 3 | Comparison of Best Buy Alternatives | 31 |
| | 3.6 | 6 | Plar | n Selection | 32 |
| | | 3.6. | 1 | National Ecosystem Restoration Plan | 32 |
| | | 3.6. | 2 | Resource Agency Support | 32 |
| | | 3.6. | 3 | Project Cost | 32 |
| | | 3.6. | 4 | Resource Significance | 32 |
| | | 3.6. | 5 | Risk and Uncertainty | 33 |
| | | 3.6. | 6 | Consistency with Corps Campaign Plan | 34 |
| | | 3.6. | 7 | Consistency with Corps Environmental Operating Principles | 34 |
| 4 | | Ass | essn | nent of Existing Resources and Environmental Consequences of the TSP | 34 |
| | 4. | 1 | Wat | er Resources | 35 |
| | | 4.1. | 1 | Water Quality | 35 |
| | 4.2 | 2 | Geo | logy and Soil Substrate | 35 |
| | | 4.2. | 1 | Hazardous, Toxic, and Radioactive Waste (HTRW) | 36 |
| | 4.3 | 3 | Aqu | atic Resources | 36 |
| | 4.4 | 4 | Inva | sive Species | 37 |
| | 4. | 5 | Fish | and Wildlife | 39 |

| | 4.5. | 1 | Federally Threatened and Endangered Species | 39 | |
|---|-------|----------------|--|----|--|
| | 4.5. | 2 | Minnesota State Listed Species | 40 | |
| | 4.6 | Air (| Quality | 40 | |
| | 4.7 | Nois | se | 40 | |
| | 4.8 | Cult | ural Resources | 40 | |
| | 4.9 | Soc | ioeconomic Setting | 41 | |
| | 4.9. | 1 | Recreation and Aesthetics | 41 | |
| | 4.10 | Env | ironmental Justice | 41 | |
| | 4.11 | Gre | enhouse Gases | 42 | |
| 5 | Cun | nulat | ive Effects | 44 | |
| | 5.1 | Pro | grammatic Cumulative Effects | 45 | |
| | 5.2 | Cun | nulative Effects to Wetlands | 45 | |
| 6 | Ten | tative | ely Selected Plan | 45 | |
| | 6.1 | Plar | n Features | 47 | |
| | 6.2 | Des | ign Considerations | 48 | |
| | 6.2. | 1 | Control Structures | 48 | |
| | 6.2.2 | | Channel Dredging | 49 | |
| | 6.2.3 | | Ditch Plug | 49 | |
| | 6.2. | 4 | Rock-lined Overflow Structures | 50 | |
| | 6.2. | 5 | Construction Access Roads | 50 | |
| | 6.3 | Des | ign Quantities | 50 | |
| | 6.4 | Con | struction Implementation | 51 | |
| | 6.4. | 1 | Construction Restrictions | 51 | |
| | 6.4. | 2 | Construction Schedule | 52 | |
| | 6.4. | 3 | Permits | 52 | |
| | 6.5 | Оре | ration, Maintenance, Repair, Rehabilitation, and Replacement | 52 | |
| | 6.6 | Proj | ect Cost Summary | 53 | |
| | 6.7 | Rea | I Estate Considerations | 54 | |
| | 6.8 | Proj | ect Performance (Monitoring and Adaptive Management) | 54 | |
| 7 | Plar | n Imp | lementation | 54 | |
| 8 | Sun | nmar | y of Environmental Compliance and Public Involvement | 55 | |
| | 8.1 | Env | ironmental Laws and Regulations | 55 | |
| | 8.2 | Coo | rdination, Public Views, and Comments | 58 | |
| 9 | Rec | Recommendation | | | |

| 10 | Finding of No Significant Impact | 60 |
|----|----------------------------------|----|
| 12 | Literature Cited | 62 |

List of Tables

| Table 2: Screening of Measures (Shaded Measures Were Screened From Further Analysis) | 25 |
|--|-------------------------|
| Table 3: Final Array of Alternatives | 28 |
| Table 4. Results of CE/ICA for Best Buy Plans. | 31 |
| Table 5: Environmental Assessment Matrix for Proposed Project | 43 |
| Table 6: CEQ's Approach for Assessing Cumulative Effects | 44 |
| Table 7. Past, existing, and potential future ecological restoration projects in the Minnesota <u>River</u> | 45 |
| Table 8: Summary of Main Project Features | 47 |
| Table 9: Top and Bottom Elevations of Stoplog Structures in the Tentatively Selected Plan | 49 |
| Table 10: Tentatively Selected Plan: Channel Dredging | 49 |
| Table 11. Estimated quantities (cubic yards) and footprints (acres) of material for the Tentative Selected Plan. | <mark>/ely</mark> 51 |
| Table 12. Tentatively Selected Plan Project First Cost (\$000) | 53 |
| Table 13: Cost Summary Table for Tentatively Selected Plan | 54 |
| Table 14. Estimated Project Schedule | 55 |
| Table 15: Compliance review with all applicable environmental regulations and guidelines | 57 |

List of Figures

| Figure 1: Bass Ponds HREP - Real Estate Map | 6 |
|---|----|
| Figure 2: Long Meadow Lake water control structure during handrail construction | 8 |
| Figure 3. 1896 Topo Map | 12 |
| Figure 4. Aerial photographs of the study area: 1957, 2004, 2017 | 13 |
| Figure 5: Annual Mean Discharge at the Jordan, MN Gage (1935-2017) | 15 |
| Figure 6: Major flood events in the study area, recorded at the Jordan, MN gage. | 15 |
| Figure 7: Summary of Existing Water Level Management Structures in the Study Area | 18 |
| Figure 8: Bathymetry Map | 19 |
| Figure 9. Conceptual model of the Bass Ponds HREP | 20 |
| Figure 10: Period of Record for the Study Area (1935-2018) | 27 |
| Figure 11. CE/ICA Analysis of all Alternatives | 30 |
| Figure 12. Incremental Cost and Output Results for the Best Buy Plans | 30 |
| Figure 13 Land Cover Types in the Study Area | 38 |

Figure 14: Bass Ponds HREP Tentatively Selected Plan

Figure 15: Example of rock-lined channel constructed by the Corps for the Long Lake project. 48

Appendices

- Appendix A Correspondence and Coordination
- Appendix B Clean Water Act Compliance
- Appendix C Plan Formulation
- Appendix D Habitat Evaluation Procedure
- Appendix E Geotechnical Analysis and Sediment Report
- Appendix F Hydraulics and Hydrology
- Appendix G Cost Engineering
- Appendix H Real Estate Plan
- Appendix I Civil Engineering
- Appendix J Structural Engineering
- Appendix K Monitoring and Adaptive Management
- Appendix L Hazardous, Toxic, and Radioactive Waste
- Appendix M Cultural Resources

1 Introduction

1.1 Study Authority

Congress authorized the Upper Mississippi River Restoration Program (UMRR) in Section 1103 of the 1986 Water Resources Development Act (WRDA) (Public Law 99-662), codified at 33 USC § 652. Over the course of its first 13 years, the UMRR program proved to be one of this country's premier ecosystem restoration programs, combining close collaboration between Federal and State partners, an effective planning process, and a built-in monitoring process. This success led Congress to reauthorize the UMRR program in WRDA 1999 (Public Law 106-53). Section 509 of WRDA 1999 adjusted the program and established the following two elements as continuing authorities:

- Planning, construction, and evaluation of fish and wildlife habitat rehabilitation and enhancement projects (known as HREPs).
- Long-term resource monitoring, computerized data inventory and analysis, and applied research (known collectively as Long-Term Resource Monitoring (LTRM) element).

Section 509 of WRDA 1999 authorizes the planning, design, and construction of the proposed Project.

1.2 Study Purpose and Scope

The purpose of this Feasibility Report with Integrated Environmental Assessment (EA), including the Finding of No Significant Impact (FONSI), is to evaluate the proposal for the Upper Mississippi River Restoration program (UMRR). The Feasibility Report and Integrated EA meets USACE planning guidance and meets National Environmental Protection Act (NEPA) requirements. USACE developed this report with USFWS serving as the federal project partner. This report provides planning, engineering, and sufficient construction details of the Tentatively Selected Plan to allow final design and construction to proceed subsequent to document approval.

The purpose of the main report is to summarize the multidisciplinary efforts of USACE, USFWS, and the State of Minnesota's Department of Natural Resources (MDNR) that led to the study recommendation. USACE organized the report to follow a general problem-solving format:

- Review existing conditions and anticipated future conditions;
- Identify project goals and objectives;
- Formulate restoration alternatives to address the goals and objectives;
- Identify costs and benefits of the restoration alternatives;
- Compare the alternatives on the costs and benefits;
- Recommend a single restoration plan for implementation; and
- Present a detailed analysis on the plan.

The detailed analysis includes considerations of design, construction, operations, and maintenance; a detailed cost estimate; a monitoring plan to gage restoration performance; real estate requirements; environmental effects; and a detailed schedule for implementation. Supporting documentation exists in the appendices of this report.

1.3 Agency Participants and Coordination

Participants in the planning for the Bass Ponds HREP included the USFWS, MDNR, and USACE. These agencies were involved in project planning because the study area is located within the Minnesota Valley National Wildlife Refuge and a portion of the Minnesota River in

Minnesota. Under federal regulations governing the implementation of NEPA, USFWS is a cooperating agency.

| U.S. ARMY CORPS OF ENGINEERS | | | | | | | |
|------------------------------|------------------------------|---------------------------------|--|--|--|--|--|
| Name | Discipline | Contribution | | | | | |
| Tom Novak | Program Manager | Program Manager | | | | | |
| Kelli Phillips | Project Manager | Project Manager | | | | | |
| Angela Deen | Lead Planner | Study Manager, Plan Formulation | | | | | |
| LeeAnn Glomski | Biologist | Environmental/HEP | | | | | |
| Jon Hendrickson | Hydraulic Engineer | Hydrology/Hydraulics | | | | | |
| Kacie Opat | Hydraulic Engineer | Hydrology/Hydraulics | | | | | |
| Jeff McGrath | Economist | Economics | | | | | |
| Luke Schmidt | Engineer | Geotechnical | | | | | |
| Paul Hegre | Engineer | Costs & Specs | | | | | |
| Paul Morken | Engineer | Civil/Layout | | | | | |
| Brad Perkl | Archaeologist | Cultural Resources | | | | | |
| Tony Horacek | Civil Engineer | Construction | | | | | |
| Jim Noren | Hydrologist | Water Quality | | | | | |
| Steph Dupey | Real Estate | Real Estate | | | | | |
| Tony Fares* | Engineer | Structural | | | | | |
| Mike Walker | Cartographer | GIS | | | | | |
| Anthony Levine | Civil Engineer | Editor & General Support | | | | | |
| | U.S. FISH AND WILDLI | FE SERVICE | | | | | |
| <u>Name</u> | Discipline | | | | | | |
| Sharonne Baylor | Environmental Engineer | | | | | | |
| Sarena Selbo | Refuge Manager | | | | | | |
| Eric Mruz | Deputy Refuge Manager | | | | | | |
| Gerry Shimek | Wildlife Refuge Specialist | | | | | | |
| Vicki Sherry | Wildlife Biologist | | | | | | |
| Chris Kane | Wildlife Refuge Specialist | | | | | | |
| Chad Lawson | Maintenance | | | | | | |
| Matt Millet | GIS Specialist | | | | | | |
| Sam Finney | Project Leader | | | | | | |
| James Myster | RHPO/Archaeologist | | | | | | |
| Nick Utrup | Fish and Wildlife Biologist | | | | | | |
| | NNESOTA DEPARTMENT OF N | IATURAL RESOURCES | | | | | |
| <u>Name</u> | Discipline | | | | | | |
| Jennie Skancke | Habitat Projects Coordinator | | | | | | |

The following individuals played an active role in the planning of the Bass Ponds project.

*Technical Lead

1.4 Project Selection Process

1.4.1 Eligibility Criteria

In January 1986, prior to enactment of Section 1103 of WRDA 1986, the U.S. Army Corps of Engineers, North Central Division, completed a "General Plan" for implementation of the UMRR

Program (formerly Upper Mississippi River System – Environmental Management Program). The USFWS, Region 3, and the five affected States (Illinois, Iowa, Minnesota, Missouri, and Wisconsin) participated through the Upper Mississippi River Basin Association. Programmatic updates of the General Plan for budget planning and policy development are accomplished through Annual Addenda.

Coordination with the States and USFWS during the preparation of the General Plan and Annual Addenda led to an examination of the Comprehensive Master Plan for the Management of the UMRS. The Master Plan, completed by the Upper Mississippi River Basin Commission in 1981, was the basis for the recommendations enacted into law in Section 1103. The Master Plan and General Plan reports identified examples of potential habitat rehabilitation and enhancement techniques. Consideration of the Federal interest and Federal policies has resulted in the conclusions below:

a. From the First Annual Addendum:

The Master Plan report and the authorizing legislation do not pose explicit constraints on the kinds of projects to be implemented under UMRS-EMP. "For habitat projects, the main eligibility criterion should be that a direct relationship should exist between the project and the central problem as defined by the Master Plan; i.e., the sedimentation of backwaters and side channels of the UMRS. Other criteria include geographic proximity to the river (for erosion control), other agency missions, and whether the condition is the result of deferred maintenance..."

b. From the Second Annual Addendum.

"(1) The types of projects that are definitely within the realm of Corps of Engineers implementation authorities include the following:

-backwater dredging
-dike and levee construction
-island construction
-bank stabilization
-side channel openings/closures
-wing and closing dam modifications
-aeration and water control systems
-waterfowl nesting cover (as a complement to one of the other project types)
-acquisition of wildlife lands"

"(2) A number of innovative structural and nonstructural solutions, which address human-induced impacts, particularly those related to navigation traffic and operation and maintenance of the navigation system, could result in significant long-term protection of UMRS habitat. Therefore, proposed projects that include such measures will not be categorically excluded from consideration, but the policy and technical feasibility of each of these measures will be investigated on a case-by-case basis and the measures will be recommended only after consideration of system-wide effects."

1.4.2 **Project Selection**

Projects are nominated for inclusion in the USACE St. Paul District's habitat restoration program by a State natural resource agency or the USFWS, based on agency management objectives. To assist the District in the selection process, the States and USFWS have agreed to use the expertise of the Fish and Wildlife Work Group (FWWG) of the River Resources Forum (RRF) to consider critical habitat needs along the Mississippi River and sequence nominated projects on a biological basis. The FWWG consists of river managers responsible for managing the river for their respective agencies. Meetings are held on a regular basis to evaluate and rank nominated projects according to the biological benefits they could provide in relation to the habitat needs of the river system. The ranking is forwarded to the RRF for consideration of the broader policy perspectives of the agencies involved. The RRF submits the coordinated ranking to the District and each agency officially notifies the District of its views on the ranking. The District then formulates and submits a project that is consistent with the overall program guidance as described in the UMRR General Plan and Annual Addenda and supplemental guidance provided by the Corps Mississippi Valley Division.

Personnel familiar with the river have screened the potential projects. Resource needs and deficiencies have been considered on a pool-by-pool basis to ensure that regional needs are being met and that the best expertise available is being used to optimize the habitat benefits created at the most suitable locations.

The Bass Ponds HREP was first identified in 2006 by the FWWG for consideration in USACE's St. Paul District habitat projects program. The study was funded and began in December 2017. The USFWS submitted an updated list of priorities for Bass Ponds and included a description of three areas ranked by priority: 1. Fisher Lake area, 2. Continental Grain Marsh Area, and 3. Bass Ponds area. The Factsheet and updated priority list can be referenced in Appendix A – Correspondence and Coordination.

1.5 Study Area

The study area is located in Scott County, Minnesota between Minnesota River Miles 15 and 21, at the convergence of the cities of Eden Prairie, Bloomington, Shakopee, and Savage, Minnesota (Figure 1). The study area is approximately 2,085 acres in size and the project features are located entirely within in the Minnesota Valley National Wildlife Refuge, which USFWS manages.

The Minnesota River drains much of west central, southwestern, and south central Minnesota and flows northeastward into the Twin Cities metropolitan area towards the Minnesota River's confluence with the Mississippi River. Most of the river floodplain is a mosaic of bottomland forest and marsh habitats. In limited areas, portions of the floodplain are farmed. Development in the form of grain terminals, quarries, and landfills are present in the floodplain, and a number of highways and railroads bisect the area. As this reach of the river is within the Twin Cities metropolitan area, much of the upland area bordering the river valley is developed or rapidly becoming so. The 9-foot navigation channel extends to river mile 14.7, while a federally authorized 4-foot channel extends to river mile 25.6 at Shakopee, Minnesota.

1.5.1 Interconnected Lakes and Marsh Complex

The study area includes three interconnected backwater lakes (Blue, Fisher, and Rice) and Continental Grain Marsh (Figure 1). When flows are greater than 26,000 cfs, the Minnesota River berms are overtopped resulting in complete inundation of the study area. During low flows (less than 10,000 cfs), the lakes are largely isolated from river inputs and water recedes by passing through water level management structures. Most often, the flow path throughout the system starts with water entering Blue Lake from the river through the control structure. The water then can be directed into Fisher Lake through the Interlake structure and finally through the Fisher Lake structure and out to the river through the Secondary structure. Rice Lake is most often separately managed due to the existing conditions of the surrounding structures. The Blue Lake structure operates both as an inlet and outlet depending on the flow conditions and water management goals. Continental Grain Marsh drains into Eagle Creek which flows into the Minnesota River.

1.5.2 Minnesota Valley National Wildlife Refuge

USFWS manages the study area as part of the Minnesota Valley National Wildlife Refuge (Refuge). The Refuge as a whole covers about 13,000 acres of the river valley, extending from river mile 4 to river mile 35 on the Minnesota River. Established in 1976, the Refuge is one of the few national wildlife refuges located within a major metropolitan area. The proposed project area is mostly on Refuge land, with Cargill and MnDOT parcels on the east end (Figure 1).

1.5.3 Blue Lake Wastewater Treatment Plant

The Blue Lake Wastewater Treatment Plant (WWTP) is located south of Blue Lake (Figure 1) and is operated by the Metropolitan Council. The WWTP is the fourth largest WWTP in Minnesota (<u>https://metrocouncil.org/Wastewater-Water/Publications-And-Resources/ES Bluelake2012 combined-pdf.aspx</u>). The Blue Lake WWTP does not discharge its processed wastewater effluent to Blue Lake but instead discharges directly to the Minnesota River upstream of Blue Lake (east of the Valleyfair parking lot).

The only discharge from the plant to Blue Lake is untreated groundwater that the plant pumps as needed to protect underground infrastructure within the facility. The plant added more dewatering capacity in 2008 after record flood events increased groundwater levels higher than targeted. Typical quantities are 1.0 to 1.5 billion gallons per year. This discharge is located in the southeast corner of Blue Lake from a 42" storm water outfall.

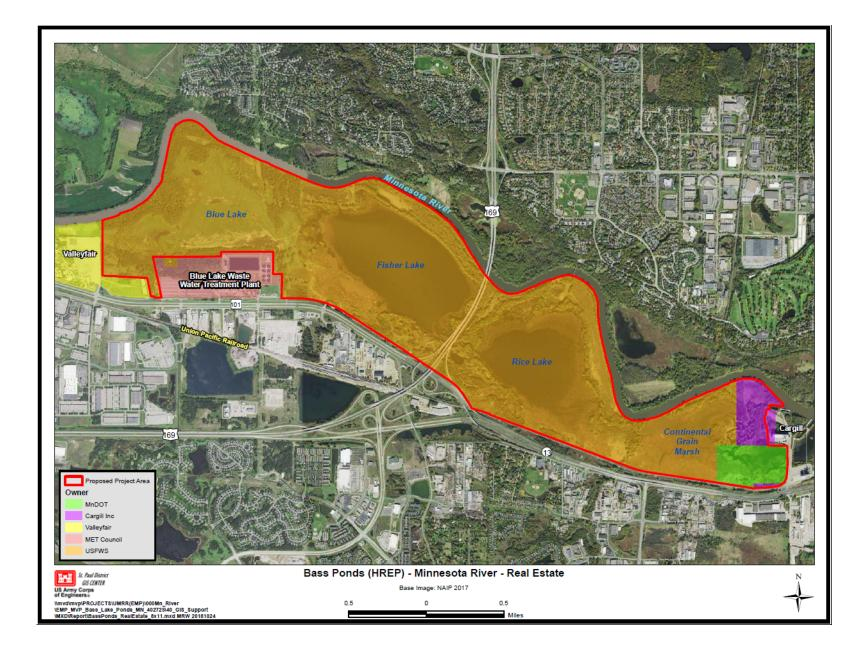


Figure 1: Bass Ponds HREP - Real Estate Map

1.5.4 Cargill West Grain Elevator and CHS Savage Terminal

Cargill is a corporation that trades, purchases, and distributes agricultural commodities among other business endeavors. CHS is a business that performs food processing. Cargill's West Grain Elevator is located on the east side of Continental Grain Marsh (Figure 1). Train and truck traffic enters the Cargill elevator site and the CHS terminal site from the south where the sites meet Minnesota Highway 13.

1.5.5 Flying Cloud Airport

Flying Cloud Airport (FCM) is located less than 1 mile northwest of the project and is one of seven airports owned and operated by the Metropolitan Airports Commission. The airport opened in 1943. FCM is located 14 miles from downtown Minneapolis and is a primary reliever airport for Minneapolis-St. Paul.

1.5.6 Neighboring Residential and Industrial Areas

In addition to the noteworthy parts of the project's physical setting, numerous residential and industrial areas neighbor the project on the south and north. On the southern border of the project area runs the Union Pacific railroad as well as OP Rail Systems, which operates a truss swing bridge on the Minnesota River immediately north of the CHS Savage grain elevator. On the northern border of the project area sits residential housing in Eden Prairie and Bloomington.

1.6 Existing and Current Studies, Reports, and Water Resources Projects

1.6.1 Rice Lake HREP

The Corps completed the Rice Lake HREP in 1998 (USACE 2012a). It consisted of four main strategies: dredging, water level management, bank stabilization, and forest restoration.

The Corps placed an earthen plug in the eastern outlet and installed a 42" culvert and stoplog structure at the western outlet. The purpose of the culvert and stoplog structure was to allow USFWS staff to manage the water levels in Rice Lake and promote optimal growth of aquatic vegetation. The Corps also installed a rock-lined spillway within the Minnesota River berm of Continental Grain Marsh to prevent interior drainage and wetland habitat loss due to riverbank erosion. An additional component was restoration of a 40-acre farm field to bottomland hardwood forest.

The Rice Lake stoplog structure is aging, and is showing signs of rust damage and deterioration (see Section 2.1.4 for additional discussion on the condition of existing infrastructure in the study area).

1.6.2 Long Meadow Lake HREP

USACE constructed the Long Meadow Lake HREP in 2006 (USACE 2004). Long Meadow Lake is a shallow floodplain lake and marsh located on the left bank of the Minnesota River between river miles 5 and 10 just downriver of the Bass Ponds HREP study area.

The selected plan for Long Meadow Lake involved the demolition of the existing culvert and concrete attachment, excavation of a channel, installation of a two-bay concrete stoplog control structure, and replacement of the secondary culvert (Figure 2). USACE designed the two-bay stoplog control structure to give the USFWS staff the ability to control water levels in Long Meadow Lake when the Minnesota River discharges are below bank full conditions. In addition, the structure decreases inflow frequency to Long Meadow Lake through the channel from the Minnesota River. This structure and proper operation allows USFWS to maintain the lake as a shallow floodplain lake and marsh, providing high quality habitat for migratory birds and aquatic

wildlife. A two-foot secondary culvert replaced the four-foot culvert that runs under the access road. The replacement culvert includes a slide gate on the upstream end for water level control.



Figure 2: Long Meadow Lake water control structure during handrail construction

1.6.3 Minnesota River Basin Interagency Study

The study is in draft form, includes authors and data from numerous federal, state, and tribal agencies and partners, and has a likely completion date of early 2019. The spatial scope of this study spans 16,770 square miles, roughly 10 million acres, and touches 37 counties. The study examines many different physical and ecological processes using hydrologic and mechanistic modeling tiered to the scale of examination:

- Tier 1 is a basin scale assessment of grassland bird and waterfowl response to alternative landscape scenarios using spatially explicit habitat models.
- Tier 2 is a biological response using Hydrological Simulation Program FORTRAN output for subbasins to assess fish species richness in response to a tight set of hydrologic metrics.
- Tier 3 is a Gridded Surface Subsurface Hydrologic Analysis limited to flow and sediment with no extension to habitat benefits for the single catchment scale model.

1.6.4 Valleyfair Wetland Mitigation

Valleyfair is an amusement park located to the west of the Bass Ponds HREP project. Recently, the park proposed to expand its facilities, which would result in the loss of 4.52 acres of wetland. To offset wetland impacts associated with its expansion project, Valleyfair has proposed a mitigation plan that includes the creation of 6.38 acres of floodplain forest wetland adjacent to the Minnesota River. An additional 4.64 acres of upland will be preserved and act as buffer to the wetland. The goal of the mitigation plan is to create a backwater wetland system connected to the Minnesota River during flood events that integrates into the Blue, Fisher, and Rice Lake complex.

In order to create the mitigation area, Valleyfair would remove topsoil and subsoil, lowering the ground surface and increasing the frequency of flood inundation. Following excavation and grading, Valleyfair would place topsoil from adjacent wetlands into the mitigation area and perform seeding using appropriate seed mixes for both floodplain forest and upland buffers. In

addition to seeding, Valleyfair would plant trees within the floodplain forest area. Species include silver maple, cottonwood, black willow, green ash, and elms.

The St. Paul District Regulatory office issued a permit and approved the mitigation plan in 2018. Valleyfair will protect the mitigation area by recording a Declaration of Restrictions and Covenants with Scott County.

1.7 Resource Significance

Federal Economic and Environmental Principles and Guidelines for Water and Related Land Resources Implementation Studies (Water Resources Council 1983) (P&G) and USACE planning guidance ER 1105-2-100 determine the criteria for the significance of resources (USACE 2000).

Protecting and restoring significant resources are in the national interest because of the scarcity of these resources. For ecosystem restoration projects, monetary and non-monetary values also quantify and qualify the resource significance. The resource's contribution to the nation's economy determines monetary value (e.g., a lake with waterfowl encourages bird-watching tour businesses) whereas technical, institutional, or public recognition of the ecological, cultural, and aesthetic attributes determines non-monetary value (e.g., a lake serves as a historic site with cultural significance).

ER 1105-2-100 illustrates these three forms of significance determining non-monetary value:

"Significance of resources and effects will be derived from institutional, public or technical recognition. Institutional recognition of a resource or effect means its importance is recognized and acknowledged in the laws, plans and policies of government and private groups. Technical recognition of a resource or an effect is based upon scientific or other technical criteria that establishes its significance. Public recognition means some segment of the general public considers the resource or effect to be important. Public recognition may be manifest in controversy, support or opposition expressed in any number of formal or informal ways. The scientific community and natural resources management agencies recognize the technical significance of resources."

1.7.1 Institutional Recognition

Congress established the Minnesota Valley National Wildlife Refuge in 1976 (PL 94-466) to provide habitat for a large number of migratory waterfowl, fish, and other wildlife species threatened by commercial and industrial development in addition to public educational and recreational opportunities. In addition to Congress, many other governmental entities and agencies as well as non-profit and private organizations have recognized the significance of the Refuge.

Federal, state, and local agencies and institutions have demonstrated tangible support for the restoration of the lake ecosystem. In 1986, Congress designated the Upper Mississippi River System as both a "…nationally significant ecosystem and a nationally significant navigation system…" in Section 1103 of the WRDA 1986. The National Research Council's Committee on Restoration of Aquatic Ecosystems targeted the Upper Mississippi River for restoration as one of only three large river-floodplain ecosystems so designated. The Upper Mississippi River Basin Association is an advocate for restoration on habitat on the Upper Mississippi River. In addition, the Upper Mississippi River Conservation Committee recognized the importance of the floodplain forest to the fish and wildlife of the river.

On September 22, 1992, former Minnesota Governor Arne Carlson said, "Our goal is that within 10 years, our children will be swimming, fishing, picnicking, and recreating in this river." Leading

up to this call to action, Minnesota River degradation was well known, and state agencies had collected critical baseline data in an innovative standardized monitoring program to document the river's condition and prioritize critical problems. The Minnesota River Assessment Project (MRAP) assessed water quality, fish, and macro-invertebrates from 1989 to 1994 using a standardized watershed assessment protocol (MPCA 2011). The Minnesota Pollution Control Agency (MPCA) shared results at public meetings with citizens and interest groups who prioritized issues discovered during the assessment. The state legislature and former Governor Carlson established the county-based Minnesota River Board to coordinate state and federal activity in the Minnesota River Basin.

Non-profit and private organizations also have recognized the significance of this resource. The Minnesota Valley National Wildlife Refuge Trust, Inc. is a 501(c)3 tax-exempt, nonprofit corporation. A settlement agreement with the Metropolitan Airports Commission to "mitigate the impact on the Refuge of the north-south runway at the Minneapolis-St. Paul International Airport" created the Trust. Thousands of flights every month travel over the Refuge, which impacts wildlife and the public's use of the Refuge. The settlement seeks to mitigate the impacts of the runway on the Refuge. The settlement created the nonprofit corporation, the Minnesota Valley Trust, and named five "supporting organizations," each of which appoints one of the five members of the Trust's board of directors. A five-member board of directors nominated by the following participating organizations governs the Minnesota Valley Trust: Audubon Minnesota, state office of the National Audubon Society; Carver County; Friends of the Minnesota Valley; Minnesota Department of Natural Resources; and the Minnesota Waterfowl Association. Each of these organizations has recognized the significance of this resource.

1.7.2 Public Recognition

The Refuge also provides environmental education, wildlife recreational opportunities, and interpretive programming for Twin Cities residents and visitors. The public can visit and learn about the Refuge at two locations managed by USFWS. The nearest location to the Project is the Bloomington Education and Visitor Center at 3815 American Boulevard East, Bloomington, Minnesota.

Additionally, the Refuge allows the following activities for members of the public:

- Environmental education and interpretation, hiking, cross country skiing, snowshoeing, wildlife observation, and nature photography.
- Biking on designated trails.
- Shore and ice fishing on most refuge waters according to state and refuge-specific regulations.
- Hunting in areas designated by Refuge Manager according to state and refuge-specific regulations.
- Berry, mushroom, and nut picking (not more than one gallon per family, for personal consumption).

Accurate quantification of public activity on the Refuge and, more specifically, at the Project is difficult due to the multiple points of public access and free admission. The public recognizes the Refuge and the Project as a nationally, regionally, and locally significant resource. In general, there is a wide range of uses for the Refuge and the Project, which extends beyond the ecological health of the Minnesota River watershed and the larger UMR watershed and directly impacts public welfare and the long-term ecological health of the region.

1.7.3 Technical Recognition

As illustrated in many MNDNR and MPCA reports, Minnesota has established a great deal of technical and historical information on webpages and in technical literature, documenting the

social and economic vulnerabilities and environmental stresses related to the Minnesota River. Basin planning has paralleled aquatic ecosystem recommendations of the National Research Council.

2 **Problem Identification**

2.1 Factors Influencing Habitat Change

Changes in land use and climate have been the main drivers of habitat change in the project area. Land use changes at the site include flood control, agriculture, industry, and transportation.

2.1.1 Land Use Change

Prior to settlers moving into the Mid-West, Native American populations hunted, fished, and lived in the Minnesota River valley, including along areas of the Refuge. Substantial land-use change occurred following European settlement, primarily in the form of conversion of native prairie and wetland into agricultural use. Historic maps and aerial imagery of the study area reveal this trend in the landscape.

Late 1800's: The 1896 topo map portrays conditions prior agricultural development when the majority of this area was wetland (Figure 3). In 1849, the Bloomington Ferry shuttled people across the Minnesota River. In 1889, the Bloomington Ferry Bridge was built, ending the Bloomington Ferry business. While the shape of the three lakes remains largely unchanged from the 1896 topo, Continental Grain Marsh appears to have drained easterly.

Mid-1900s: An image from 1957 illustrates that the wetlands were converted to agricultural fields and grain companies connected by rail lines were constructed across Minnesota and Wisconsin (<u>http://www.soyinfocenter.com/HSS/cargill.php</u>). With the formation of the Refuge, some of the agricultural fields were acquired and converted back to floodplain forest and wetland habitat. During this period, the hydrology of Continental Grain Marsh was altered to reverse flows westward.

Today: One of the most dramatic changes to the study area in the final aerial image is the new Bloomington Ferry Bridge (Hwy 169), which was completed in 1996. Hwy 169 is the main artery connecting Shakopee to Bloomington and runs directly between Fisher Lake and Rice Lake. In the mid-1990s loss of a beaver dam on the west end of Continental Grain Marsh resulted in the formation of a new side-channel. The newly formed channel continues to widen, and has directed flows into Eagle Creek and significantly reduced water levels in the marsh. Since formation of the new side channel, its width has increased significantly due to floodwater events (from less than 5 ft to over 20 ft today).

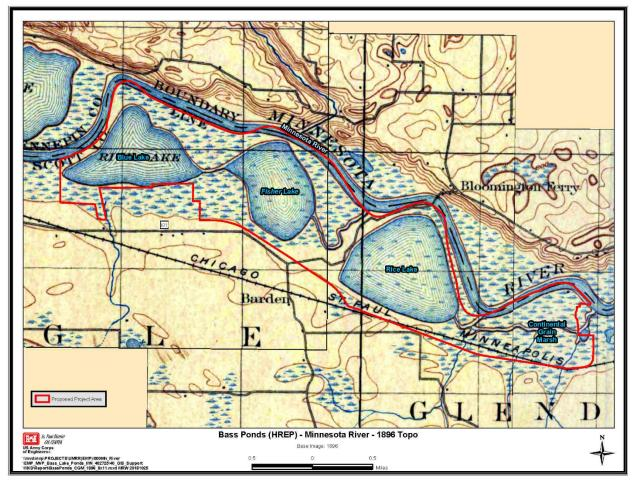


Figure 3. 1896 Topo Map




Figure 4. Aerial photographs of the study area: 1957, 2004, 2017

2.1.2 Climate Change

ECB No. 2018-14 (USACE 2018) provides guidance for incorporating climate change information in hydrologic analyses in accordance with the Corps overarching climate change adaptation policy. It calls for a qualitative analysis and provides links to online tools that can be used in this qualitative analysis. The goal of a qualitative analysis of potential climate threats and impacts to Corps hydrology-related projects and operations is to describe the observed present and possible future climate threats, vulnerabilities, and impacts specific to the study goals or engineering designs. This includes consideration of both past (observed) changes as well as potential future (projected) changes to relevant climatic and hydrologic variables. For additional details on the climate change analysis completed for this study please see Appendix H.

The U.S. Global Research Program completed its Third National Climate Assessment in 2014. It states that:

"in the Upper Midwest extreme heat, heavy downpours, and flooding will affect infrastructure, health, agriculture, forestry, transportation, air and water quality, and more. Climate change will tend to amplify existing risks climate poses to people, ecosystems, and infrastructure. Direct effects will include increased heat stress, flooding, drought, and late spring freezes. Climate change also alters pests and disease prevalence, competition from non-native or opportunistic native species, ecosystem disturbances, land-use change, landscape fragmentation, atmospheric and watershed pollutants, and economic shocks such as crop failures, reduced yields, or toxic blooms of algae due to extreme weather events. These added stresses, together with the direct effects of climate change, are projected to alter ecosystem and socioeconomic patterns and processes in ways that most people in the region would consider detrimental."

Studies on the Minnesota River Basin, as well as analyses on this study area support the U.S. Global Research program's findings of wetter and warmer climate in the future (climate change analysis shown in Appendix H - H&H).

2.1.3 Altered Hydrology in Study Area

Land-use and climate change have altered the hydrology of the Minnesota River basin, and as a result the study area is experiencing increased flows. The Lower Minnesota River Watershed District found that annual runoff, total phosphorus, and total suspended solids have all significantly increased in the last 50-60 years (Draft Report, 2018). Since 1943, the average annual discharge has almost quadrupled from 2,500 cfs to 8,000 cfs (depicted by the trend line in Figure 5).

An analysis conducted by USACE on the period of record in the study area (1935-2018) found a greater number of overbank flood events. Hydrologic conditions from the 1935-1942 timeframe were analyzed, but due to the extreme drought conditions during this time period should not be used to establish trends that might be used in engineering decisions. Instead, the trends used for engineering decisions are within the 1943-2018 timeframe. The results for the 1943-2018 timeframe indicated that there has been a statistically significant increase in the number of days each year that a bankfull flood event occurs in the study area (flows greater than 26,600 cfs). These events result in the project area lakes filling up with turbid water which reduces the quantity and quality of aquatic vegetation and degrades habitat.

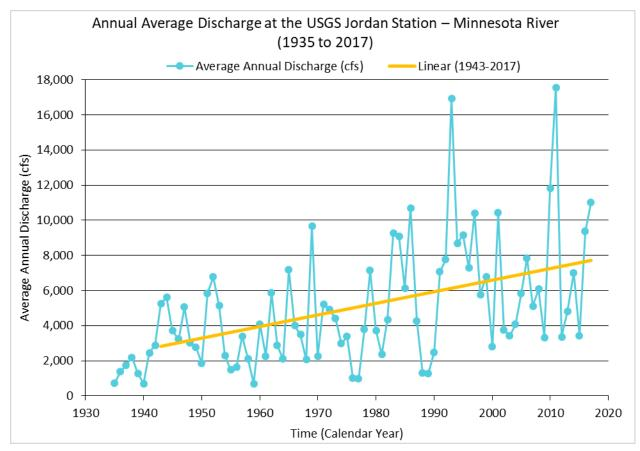


Figure 5: Annual Mean Discharge at the Jordan, MN Gage (1935-2017)

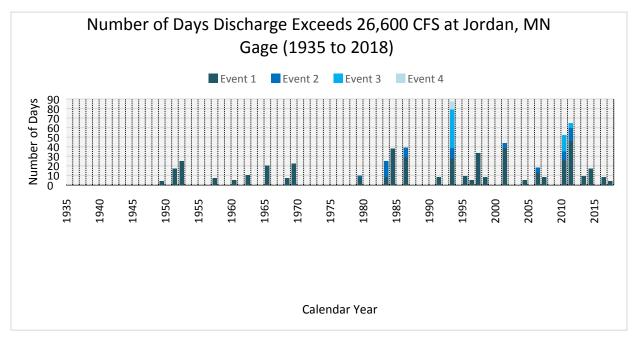


Figure 6: Major flood events in the study area, recorded at the Jordan, MN gage.

Furthermore, the 8 years with the greatest number of days of bankfull flood events have all occurred since 1980 (Figure 6 and Appendix F – Hydraulics & Hydrology). For example, in 2018 there were 4 major flooding events in the study area, where discharge of 26,600 cfs was met or exceeded 4 different times that year.

The duration of high or low flows has ecological and engineering significance. Ecologically, the number of days of high flow per year can affect vegetation communities, aquatic organisms, sediment transport, nutrient cycling, and other ecological components and processes. Extended periods of low flows can result in longer residence times in aquatic areas causing increased water temperatures, changes in dissolved oxygen, and higher incidence of algae blooms. From an engineering perspective, longer durations of high flows that overtop ecosystem restoration project features could become detrimental to these structures by causing erosion, increased sediment deposition, and affecting the establishment of riparian vegetative communities. Low flows, if associated with drought conditions, can also affect the establishment of the planted vegetation used to stabilize ecosystem restoration project features.

Many aquatic vegetation and wetland plants life cycles and habitat requirements depend on water level fluctuations. Lower water levels in the summer or fall allow for seed beds to be exposed for germination, consolidate sediments, and oxidize nutrients making them readily available to plants.

Wetland habitat quality has gone down as a result of sustained high water in the three lakes. Sustained high pool has reduced the diversity of aquatic plants within the lakes, and the shorelines are dominated by river bulrush and cattails. Not only does the altered hydrology reduce the quality of wetland habitat and aquatic plant diversity, it also impacts the ability for migrating waterfowl to utilize quality nesting and resting habitat.

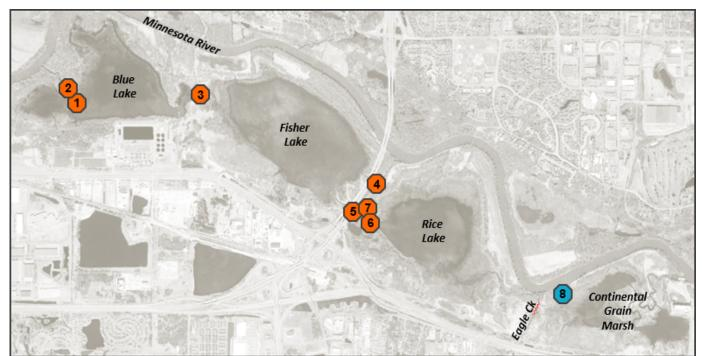
2.1.4 Water Management Infrastructure in the Study Area

The increasing trend in the number of overbank flood events has negatively impacted the habitat in the study area. Blue, Fisher, and Rice Lakes consistently experience full pool elevations. Compounding the impacts from prolonged high water and peak flow events, is the inability of water in the study area lakes to recede, even after the Minnesota River has gone down.

The primary impedance of flow between these connected systems are the condition of the existing connecting channels and the existing structures located within. There are eight existing structures within the study area, seven of which are not expected to last for the 50-year period of analysis (Figure 7). The existing structures no longer function as intended and/or do not operate holistically for the current desired management of the system for a number of reasons:

- Deteriorating All of the stoplog structures on the Refuge are constructed out of corrugated metal pipe (CMP) and are round culverts. Current structure design approaches are going away from using CMP as this material does not typically last more than 20 years. The CMP stoplog structure at Rice Lake is 20 years old and rusting. Road salt from Hwy 169 may be a contributing factor, as it appears that the structures with the closest proximity to the highway have the most rust damage.
- No longer functional –The stoplog structure at the Fisher Lake outflow is completely collapsed, preventing drawdowns of Fisher Lake. At Continental Grain Marsh, the failure of a beaver dam has resulted in the formation of a new side channel that has significantly eroded over a short period of time draining the west side of the marsh (See 2017 image, Figure 4). Consequently, the marsh spillway (constructed as a part of the Rice Lake HREP) is no longer functional as the hydrology of the system has further changed and now drains into the adjacent Eagle Creek trout stream.

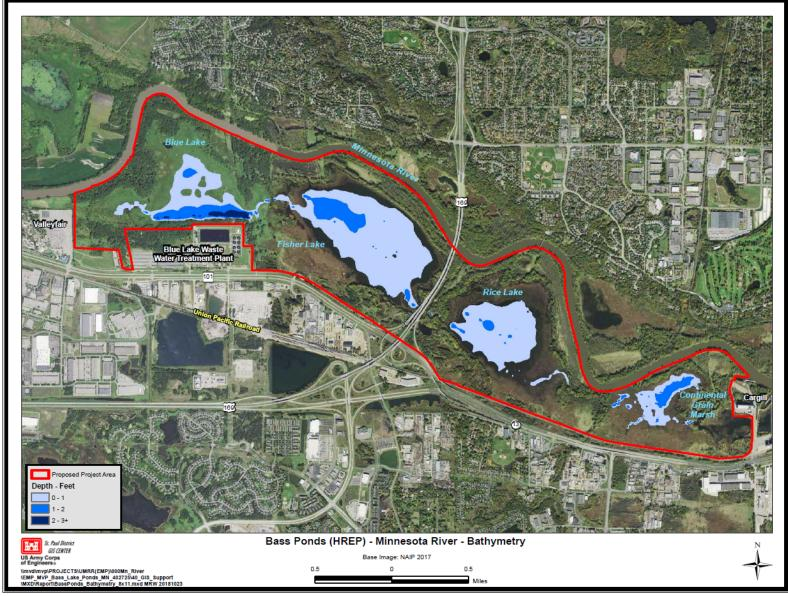
 High O&M – Many outlets are too small to allow effective drawdowns and easily clog with debris. Existing culverts are 42" in diameter or less and the drawdown rate is twice as long compared to more recently designed structures that can handle the increased flows observed in the more recent hydrologic regime. Debris and sediment has filled in some of the outflowing channels, constricting flows. Beavers have also contributed to the clogging of outlet channels and the existing structures. Currently, the Blue Lake structure requires the most O&M in the study area.

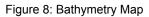


| Structure Location | | Туре | Size | Material | Year Built | Structure Objective | Condition | Meets Objective | Project Life (50 yrs) |
|--------------------|---------------------------------|------------------|---------|----------|-------------------|--|---|--------------------|--------------------------|
| 1 | Blue Lake | Gated Stoplog | 10x8' | Metal | 1985 ¹ | Drawdown Blue Lake | High O&M, design difficulties | Partial | No |
| 2 | Blue Lake | Culvert | 84" | Metal | 1985 ¹ | Road crossing for O&M | Rusting, high debris | Yes | No |
| 3 | Interlake | Stoplog | 30" | Metal | 1985 ¹ | Move water from Blue to Fisher Lake | Unable to fill Fisher or Rice (invert 3ft higher), undersized | No | No |
| 4 | North Fisher Lake | Stoplog | 36" | Metal | 1985 ¹ | Move water from Fisher to Minnesota River | Silted in, does not pass flows | No | No |
| 5 | South Fisher Lake | Stoplog | 36" | Metal | Unknown | Drawdown Fisher, Fill Rice Lake | Collapsed, undersized | No | No |
| 6 | Rice Lake | Stoplog | 42" | Metal | 1998 | Drawdown/Fill Rice Lake | Rusting, undersized | Yes | No |
| 7 | Secondary Outlet | Stoplog | 48" | Metal | Unknown | Move water from Fisher to Rice Lake | Rusting, clogged with debris, undersized | Yes | No |
| 8 | Con Grain Marsh ² | Overflow | 30x100' | Rock | 1998 | Maximum level of marsh | Silted, does not impact functionality | Yes | Yes |

¹MNDNR Permit #85-6039; ²Rice Lake HREP feature

Figure 7: Summary of Existing Water Level Management Structures in the Study Area





2.2 **Problem Summary and Interactions**

Each of the historic changes and problems identified above has influenced the resulting habitat conditions present today in the study area. The problems were combined and summarized in a conceptual model to show how they may be interacting with one another (Figure 9).

In summary, changes in climate and land-use are the main drivers that have altered the hydrology in the study area. As a result, the existing habitat experiences prolonged periods of high water, degrading wetland habitat, reducing aquatic plant diversity, and ultimately reducing the habitat quality for waterbirds (nesting, resting, and food habitat). Several water level management actions have been taken in the past that are no longer functioning in a way that holistically addresses the current habitat improvement objectives.

The desired new endpoint is providing water level management capabilities that increase the ability of managers to draw floodwaters off lakes and increase the number of days of low water conditions during the growing season.

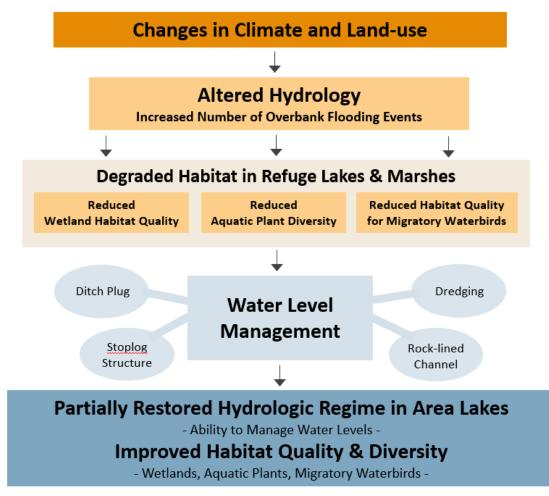


Figure 9. Conceptual model of the Bass Ponds HREP

2.3 Estimated Future Without-Project Conditions

The Future Without Project (FWOP) condition is the forecasted condition of the project area for the next 50 years assuming that no significant action is taken to address the resource problems identified.

Based on the information discussed above, baseline conditions for a variety of wetland plant species and migratory birds expected to occur in the type of habitat in the study area would generally be considered marginal in many areas. The lake's overall shallow average depth combined with nearly annual flood events limit the ability of the system to have naturally occurring low-level conditions.

The increased duration of full lake pool will continue to occur more often according to the climate change and major flooding analysis. This full lake pool results in poor emergent and submergent habitat for migratory birds.

Furthermore, in the absence of a project, deterioration and failure of existing structures is expected to continue. The existing corrugated metal pipe culverts are expected to continue to rust and eventually collapse within the next 50 years. The Fisher Lake outlet structure is already collapsed which has caused erosion of an adjacent berm and has altered the flow path through the highway holding pond.

3 Plan Formulation

Plan formulation for the Bass Ponds HREP has been conducted in accordance with the six-step planning process described in *Economic and Environmental Principles and Guidelines for Water and Related Land Resources Implementation Studies* (1983) and the *Planning Guidance Notebook* (ER 1105-2-100). The six steps in the iterative plan formulation process are: 1) Specify the water and related land resources problems and opportunities of the project area; 2) Inventory and forecast existing conditions; 3) Formulate alternative plans; 4) Evaluate alternative plans; 5) Compare alternative plans; and 6) Select the recommended plan.

The basis for selection of the Tentatively Selected Plan is fully documented below, including the logic used in the plan formulation and selection process.

3.1 Problems and Opportunities

USACE's planning process starts with identifying problems and associated opportunities within the geographic scope of the project area. Problem statements are concise characterizations of the broad issue addressed by the project. Opportunity statements follow each problem and consist of an array of opportunities through planning and construction activities. Opportunities can directly solve the problem or can indirectly solve the problem. From the list of problems and opportunities, and in collaboration with agency partners, USACE drafts objectives for the project. USACE determines the success of the project planning by the fulfillment of the objectives through identified measures.

Problem Statements

- Reduced wetland habitat quality
- Reduced aquatic plant diversity
- Reduced habitat quality for migratory waterbirds
- Degradation of wetland habitat within Continental Grain Marsh
- Limited ability to effectively draw down lake levels during periods of high water
- Inability to fill lakes during drought conditions

Opportunities

- Increase bird feeding and nesting habitat
- Increase recreational opportunities where compatible with overall project goals and objectives

3.2 Objectives and Constraints

Based on the project's problems and opportunities, USACE listed specific objectives below. USACE planning guidance ER 1105-2-100 provides guidance for developing objectives and specifies that objectives must be clearly defined and provide the effect desired, the subject of the objective, the location where the effect will occur and the timing and duration of the effect. For the purpose of this report, the timing or duration of the objectives is assumed to be the 50 year period of analysis. Project objectives should be specific, measurable, attainable, risk informed, and timely (SMART). The performance targets to measure the success of each objective are discussed in Appendix K – Monitoring and Adaptive Management.

Bass Ponds HREP Objectives:

- 1. Increase the diversity and percent cover of desirable emergent aquatic plant species.
- 2. Increase the diversity and percent cover of desirable submergent aquatic plant species.
- 3. Provide quality feeding and resting habitat for a wide variety of waterfowl and waterbirds with particular emphasis on fall migrating waterfowl.

Planning constraints are temporary or permanent limits imposed on the scope of the planning process and the choice of solutions. These limits can be related to the ecological, economic, engineering, legal, and administrative aspects of a project. Some constraints are states of nature, whereas others are based on the design of built structures and other engineering considerations. Legislation and decision makers can impose other constraints; such human-imposed constraints are possible to change. USACE established the following planning constraints to guide and set boundaries on the formulation and evaluation of alternatives.

- Institutional constraints: Avoid or minimize impacts to flood stages and navigation.
 - Restoration measures should not increase flood heights or adversely affect private property or infrastructure.
- Engineering constraints: Construction access must be feasible.
 - Avoid natural gas pipeline.
- Environmental constraints: Construct measures consistent with federal, state, and local laws. Compliance and coordination under NEPA emphasizes the importance of environmental impacts to be minimized and avoided, as much as possible. Therefore, the following constraints are considered when analyzing alternatives:
 - Avoid impacts to adjacent trout stream, Eagle Creek.
 - Minimize waterbird and migratory bird impacts
 - Avoid adverse impacts to cultural resources

3.3 Management Measures and Screening

A management measure is a feature (a structural element that requires construction or assembly on-site) or an activity (a nonstructural action) that can be combined with other management measures to form alternative plans. Management measures were developed to address project area problems and to capitalize upon project area opportunities. Management

measures were derived from a variety of sources including prior studies, the NEPA public scoping process, and the multidisciplinary, interagency project delivery team.

Screening of measures is a process whereby various criteria are evaluated to better characterize a specific measure and the likelihood that it can achieve cost effective restoration. The evaluation criteria identified in the P&G were used to identify the alternative management measures retained for further consideration. The purpose of this preliminary screening is to narrow down the number of alternatives to be subjected to detailed further analysis; however, it will not preclude resurrecting a measure at a future date if it becomes apparent that a measure was screened out based on incomplete data or an invalid assumption. The measures that are retained for further consideration must derive from the planning objectives for the project, must be feasible within the project constraints, and must be considered to best meet the screening criteria within the range of alternatives considered.

Alternative plans are developed from the measures carried forward; if a measure is not justified and not carried forward, the measure would not be further developed into an alternative plan. Alternative plans are different combinations of various sizes and scales of measures that would contribute to attaining the planning objectives. A measure may stand alone as an alternative plan that can be implemented independently of other measures, resulting in some achievement of the planning objectives. Measures are screened against selected criteria in the first iteration of the planning process and alternative plans are developed and screened against the same criteria in a later iteration of the planning process. Review of the four formulation criteria suggested by the P&G (completeness, effectiveness, efficiency, and acceptability, defined below) and resource significance (institutional, public, and technical) were used to aide in the selection of the Tentatively Selected Plan.

- **Completeness** Completeness is the extent to which the alternative plans provide and account for all necessary investments or other actions to ensure the realization of the planned effects.
- **Effectiveness** Effectiveness is the extent to which an alternative plan alleviates the specified problems and achieves the specified objectives.
- Efficiency Efficiency refers to cost-effectiveness and the most efficient allocation of other resources. Efficiency is the extent to which an alternative plan is the most costeffective means of alleviating the specified problems and achieving the specified objectives.
- Acceptability Acceptability refers to the workability and viability of the alternative with respect to acceptance by state and local entities and the public compatibility with existing laws.
- Institutional Recognition The importance of an environmental resource is acknowledged in the laws, adopted plans, and other policy statements of public agencies, tribes, or private groups.
- **Public Recognition** Some segment of the general public recognizes the importance of an environmental resource, as evidenced by people engaged in activities that reflect an interest or concern for that particular resource.
- **Technical Recognition** The resource qualifies as significant based on its "technical" merits, which are based on scientific knowledge or judgment of critical resource characteristics. Technical significance should be described in terms of one or more of the following criteria or concepts: scarcity, representativeness, status and trends, connectivity, limiting habitat, and biodiversity.

The first step taken in this study was to identify general locations and categories of potential improvements that would satisfy the study objectives. The process began with several discussions concerning the management goals and objectives discussed in the previous section, as well as the USFWS 3 priority areas. Based on site visits and interagency discussions, it was agreed to screen out the third priority area (Bass Ponds) from further consideration; It was determined that restoration and enhancement measures to improve this area would jeopardize the adjacent trout stream (Ike's Creek), which the Refuge and project delivery team decided was not worth the risk. In addition, early in the planning process it was determined that no action would be taken at Hogback Ridge Dike south of Bass Ponds as clear problems or opportunities for habitat restoration were not identified.

An array of general measures was developed for the remaining study area from which alternative plans were developed:

- No Action The no action measure is defined as no implementation of a project to modify habitat conditions in the project area. The No Action Alternative is required under NEPA for comparison of proposed actions to a baseline condition.
- Water Level Management (WLM) Management of the water elevation within the study area could enhance aquatic habitat. Common designs for water level management include stoplog structures, pump stations, gated structures, and rock-lined overflows (USACE 2012b). A full or partial drawdown could consolidate sediments and expose the seedbed to stimulate plant germination and growth. A drawdown could be conducted during the growing season (June August) to best promote aquatic plant growth. In the fall, WLM structures could be used to hold water to optimize seasonal habitat for waterbirds (e.g., feeding, nesting, resting). WLM structures can also be used to drawdown water from one system to fill another; thereby reducing impacts during drought conditions. A disadvantage of this measure can be annual operation and maintenance: stoplogs require manual adjustment and monitoring, culverts can clog with debris or by beaver activity, the size and complexity of some designs can be costly. However, given the numerous advantages of this measure, the planning team retained it for further evaluation.
- Habitat Dredging Habitat dredging is a measure often used to improve overwintering centrarchid habitat. When designed correctly, the increased water depth from habitat dredging creates a larger volume of water with the proper levels of dissolved oxygen and temperature greatly improving winter habitat conditions for centrarchids. Habitat dredging was primarily considered for Blue Lake due to the known shallow water depths in Fisher and Rice Lake. However, after receiving the bathymetry data it was found that Blue Lake was predominantly shallow as well, therefore significant dredging and disposal of material would need to occur in order for this measure to be effective. Additionally, this measure did not meet the project objectives of enhancing habitat for aquatic vegetation and migratory birds, therefore it was screened from further consideration.
- Access Dredging To facilitate access to areas to construct project features or to facilitate flow to water level management structures. While determined not necessary for habitat dredging or access to other features, it was determined that access dredging would need to be evaluated further in combination with water level management in order to allow flow to reach and pass through structures successfully.
- Floodplain forest creation/enhancement Floodplain forest creation or enhancement could serve a variety of habitat purposes in the study area. Floodplain forests increase habitat diversity and provide habitat niches that have been lost in the Upper Mississippi River. In the study area, some agricultural land has already been converted back to floodplain forest.

However, within the study area, no opportunities for floodplain forest restoration were identified. The lake, marsh, and wetland environments are the only habitat types considered forward for restoration; this measure was screened from further consideration.

| Measure | Location | Retained | Justification for Elimination or Retention |
|--|--|----------|--|
| No Action | | Yes | All alternative plans must be compared to No Action Alternative. |
| Water Level Management Stoplog Structure Rock-lined Channel Dredging to Structures Plug Pump Station | All Sites All Sites All Sites CGMarsh Blue & CGM | Yes | Complete, Effective, Efficient, and Acceptable. Would improve wetland habitat quality, improve diversity of aquatic vegetation, and habitat for migratory waterbirds. |
| T-structure Dikes Gated Structure CMP Culverts | Rice-Fisher Bass Ponds Blue Lake All Sites | No | Not Acceptable; Safety concerns. No clear problems identified. Does not meet objectives; Not cost-effective. Not Effective or Efficient. |
| Habitat Dredging | Blue Lake | No | Does not meet objectives; Does not meet P&G criteria. |
| Floodplain Forest | All Sites | No | Does not meet objectives; Does not meet P&G criteria. |

Table 1: Screening of Measures (Shaded Measures Were Screened From Further Analysis)

The measures retained for further consideration (no action, stoplog structures, rock-lined channels, access dredging, plugs, and pump stations) were derived from the planning objectives for the project, and are considered to be the most complete, effective, efficient, and acceptable within the range of measures considered. Increments and scales of the retained measures were developed and combinations of the different scales and increments of the measures were be used to formulate alternative plans.

3.4 Formulation of Alternatives

Alternatives are combinations of measures that would contribute to attaining the planning objectives. A measure may stand alone as an alternative plan that can be implemented independently of other measures, resulting in some achievement of the planning objectives. Measures can also be combined to form an alternative plan. Measures that were deemed feasible were carried forward for consideration in the development of alternatives.

Some of the important factors that led to the development of the final array of alternatives for this project are described below. Alternative development is a complex, iterative process with many inputs, and the hydrologic analysis of the study area was the most influential in the development of alternatives leading up to the Tentatively Selected Plan.

3.4.1 Drawdown Analysis for Blue-Fisher-Rice System

To evaluate the effectiveness of water level management measures in the Blue-Fisher-Rice Lake system, several iterations of hydrologic modeling and analyses were conducted. A 2D HEC-RAS model was used to analyze and optimize water level management of the interconnected Blue-Fisher-and Rice Lake. Using the nearby Jordan Gage existing data, and incorporating inputs from the Blue Lake Wastewater Treatment Plant and precipitation. In the areas where the existing structures haven't failed, the existing 42" culverts are currently underdesigned to pass the increased number of high flow events from the Minnesota River each year. The analysis explored several different scales of culvert sizes and materials to determine efficient drawdown rates. Initial model runs using standard round culvert sizes of 42", 60", and 72" required almost twice as many days to drawdown the system as the newer design of 5'x6' rectangular bays (as used in the Long Meadow Lake HREP). Additionally, anecdotal information from the USFWS suggested that the round culverts experienced more debris build-up than the rectangular culverts. The corrugated metal pipe material was also a downside to the existing structures in the study area – as they are susceptible to rusting, and likely would not last the 50-year period of analysis. More recent water level management projects, like Long Meadow Lake, have moved toward using concrete over CMP for this reason.

The results of the preliminary drawdown analysis are summarized below:

- **Culvert Sizing:** Five-foot wide by Six-foot high rectangular concrete box culverts were the best balance between drawdown rates and structure operation and maintenance. The USFWS has experience with a similar size structure at Long Meadow Lake and considers this a desirable size.
- **Drawdowns:** Water level management through replacing the existing structures with new 5'x6' bays resulted in a successful drawdown that could be maintained throughout the growing season. A successful full drawdown was defined as a 30 day drawdown by mid-July. Based on the period of record (Figure 10), a successful full drawdown could be achieved 86% of the years (1935-2018). Based on the more recent hydrologic regime (1981-2018), a successful drawdown could be achieved 79% of the years.
- **Dependencies:** Water level management structures would be required between Blue, Fisher, and Rice Lakes in order for the interconnected lake system to have successful drawdowns as well as filling capabilities. For example in order to fill Rice Lake, structures are required between Blue and Fisher, as well as between Fisher and Rice (the Secondary Outlet) in order to redirect and hold flows in Rice Lake.

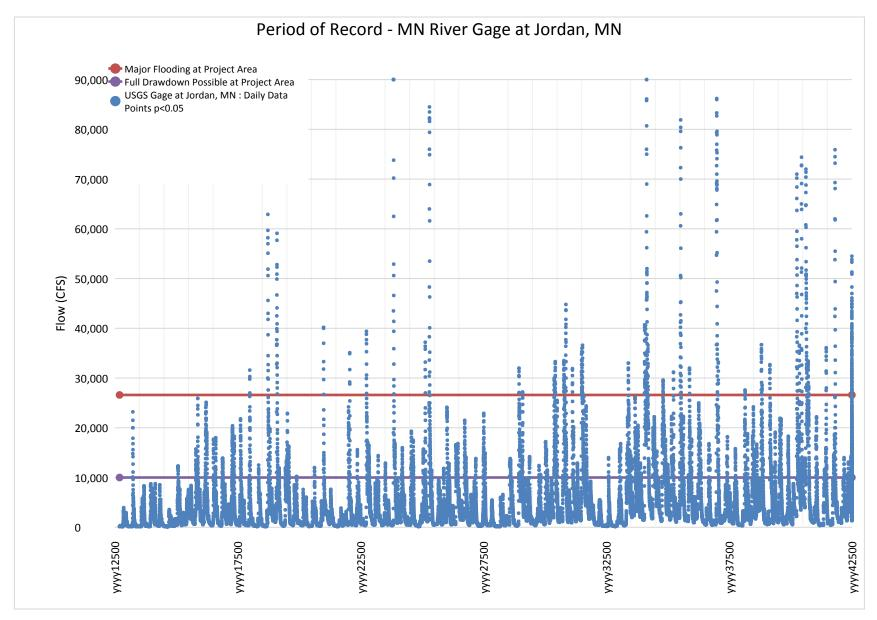


Figure 10: Period of Record for the Study Area (1935-2018)

3.4.2 Drainage Analysis of Continental Grain Marsh

A drainage analysis was conducted for Continental Grain Marsh to evaluate the location of low elevation points along the natural levee separating the marsh from the Minnesota River within the marsh and determine locations where modifications could be made to hold more water within the marsh. Using LIDAR and HEC-RAS modeling, the lowest elevation along the Continental Grain Marsh levee is no longer the Rice Lake HREP rock spillway. The new primary outlet is the channel on the west side of the Marsh where the former beaver dam was lost.

3.4.3 Final Array of Alternatives

The drawdown analysis of the Blue-Fisher-Rice Lake system, as well as a drainage analysis of the Continental Grain Marsh site, was conducted during the initial development of alternatives (see Appendix H – H&H, and Appendix C – Plan Formulation for further details on initial alternatives). The final array of alternatives is summarized in Table 2.

As a result of the drawdown and drainage analyses of the study area, three standalone alternative groupings were formed, each with different water level management capacities:

- **BFR Alternative** (Blue-Fisher-Rice Alternatives): consisting of a stoplog structure with a rock-lined overflow at each of the lake sites. Different combinations of this alternative included an analysis of a range of max and min numbers of stoplog structures at each lake outlet to determine the most effective design to achieve a fast drawdown rate. (BFR1 was the largest with a maximum of 4 bays at Blue Lake to BFR6 with only 1 bay at each outlet).
- **M1 Alternative** (Marsh Alternative #1); consisting of an earthen plug at Continental Grain Marsh.
- **M2 Alternative** (Marsh Alternative #2): consisting of an earthen plug and a stoplog structure for water level management at Continental Grain Marsh.

| | | Blue | e-Fisher-Rio | Con Grain Marsh | | | |
|------------------|---------|-------|--------------|-----------------|-------|----|----|
| Site | Feature | BFR 1 | BFR 4 | BFR 5 | BFR 6 | M1 | M2 |
| Blue Lake | Stoplog | 4 | 4 | 2 | 1 | | |
| Interlake | Stoplog | 2 | 1 | 1 | 1 | | |
| Fisher Lake | Stoplog | 1 | 1 | 1 | 1 | | |
| Secondary Outlet | Stoplog | 2 | 1 | 1 | 1 | | |
| Rice Lake | Stoplog | 1 | 1 | 1 | 1 | | |
| Con Grain Marsh | Plug | | | | | x | х |
| Con Grain Marsh | Stoplog | | | | | | 1 |

Table 2: Final Array of Alternatives

In addition to these standalone alternative groups, a pump station increment was also considered for the BFR Alternatives as well as for the Marsh Alternatives:

- **Cp** (Continental Grain Marsh Pump): an increment that could be added to M1 or M2 that included adding a pump station to Continental Grain Marsh that could fill the marsh during low-water (drought) conditions.
- **Bp** (Blue Lake Pump): an increment that could be added to any BFR alternative that consists of a pump station at Blue Lake to fill the BFR system during low-water (drought) conditions.

The various combinations of these alternatives amounted to 45 different alternatives, including the No Action Alternative (Appendix C - Plan Formulation).

3.5 Evaluation and Comparison of Alternatives

This section describes the final array of feature groups and alternatives that were evaluated. It also documents the process used to determine the potential costs and habitat benefits of each alternative.

3.5.1 Environmental Benefit Analysis

To quantify habitat benefits of the proposed alternatives for the Bass Ponds HREP, the USFWS Habitat Evaluation Procedure (HEP) was used (USFWS 1980). The HEP methodology utilizes Habitat Suitability Index (HSI) models to rate quality of habitat on a scale of 0 to 1 (1 being optimal). The HSI value is multiplied by the number of acres of available habitat to obtain Habitat Units (HUs); the HSIs and acreages are then projected into the future. One HU is equivalent to 1 acre of optimum habitat. HUs are then averaged annually across the project's 50-year period of analysis, referred to as Average Annualized Habitat Units (AAHUs). By comparing the AAHUs of the No-Action Alternative to each of the action alternatives, the benefits can be quantified (net gain in AAHUs).

Based on the management objectives of the resource agencies in this portion of the river, wildlife "bluebook" models were used to quantify habitat benefits and evaluate effectiveness of the proposed measures. To quantify the changes in aquatic habitat, the dabbling duck HSI model (Devendorf 2013) was used. This model has been applied to other HREPs in the UMR and are certified by the USACE Ecosystem Planning Center of Expertise (ECO-PCX). For a detailed discussion of the HEP conducted for this study, see Appendix D – Habitat Evaluation Procedure.

3.5.2 Cost Effectiveness & Incremental Cost Analysis

Corps guidance requires a cost effectiveness analysis and incremental cost analysis (CE/ICA) for determining what project features and design alternatives should be built based on a comparison of quantified habitat benefits (outputs) and estimated costs of alternative designs. This process identifies which alternatives or combinations of features fully or partially meet the objectives of the project and at the same time are the most cost effective. A cost effective analysis is conducted to ensure that the least cost alternatives have been identified. Subsequent incremental cost analysis is conducted to evaluate changes in cost for increasing levels of environmental output.

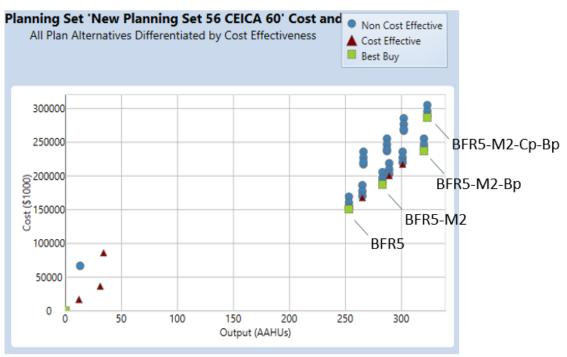
CE/ICA is a three-step process: (1) calculate the environmental outputs for each alternative; (2) determine a cost estimate for each alternative; (3) compare and evaluate the alternatives based on habitat benefits and costs.

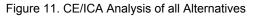
Costs were annualized (AACost) over a 50-year period of analysis at an interest rate of 2.875% for Fiscal Year 2019. These costs included initial construction with mobilization and demobilization, contingency (32%), planning, engineering, and design (14.8%), and construction management (7.9%) above the actual estimated cost for construction. Additionally, operation and maintenance (ranging approximately \$2,000 to almost \$60,000 per year for 50 years), adaptive management (3%), and interest during construction (2 years of construction was assumed for all alternatives) were included in each alternative.

The incremental analysis for each alternative was accomplished using the Corps Institute for Water Resources Planning Suite II. The results of the CE/ICA analysis is displayed in Figure 11. The incremental cost per unit of output for best buy plans are displayed in Figure 12. Refer to Appendix C – Plan Formulation, for the detailed table and results of the analysis.

Of the 45 generated plans, six plans were considered Cost Effective, five of which were considered Best Buys, including the No-Action Alternative. "Cost Effective" means that for a

given level of non-monetary output, no other plan costs less, and no other plans yields more output for less money. "Best Buys" are the more efficient plans.





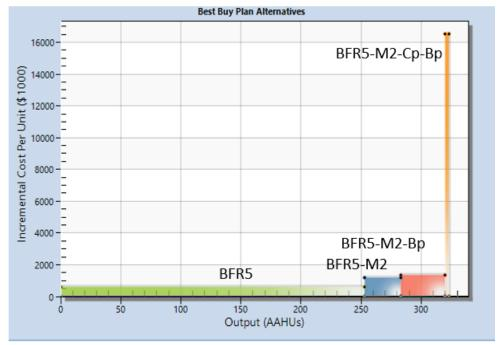


Figure 12. Incremental Cost and Output Results for the Best Buy Plans

The Best Buy plans presented provide the information necessary to make well-informed decisions regarding desired project scale and features. Progressing through the increasing levels of output for the alternatives in helps determine whether the increase in output is worth the additional cost. As long as decision makers consider a level of output to be "worth it",

subsequent levels of output are considered. When a level of output is determined to be "not worth it", then subsequent levels of output will also likely be "not worth it", and the final decision regarding desired project scale and features for environmental restoration will be reached.

Typically in the evaluation of Best Buy plans, "break points" are identified in either the last column in Table 3, or in the stair-step progression from left to right in Figure 12. Break points are defined as significant increases or jumps in incremental cost per output, such that subsequent levels of output may not be considered "worth it". Identification of such break points can be subjective. For this study, break points were identified between each of the three Best Buy plans (No Action, Alternative BFR5-M2, BFR5-M2-Bp and BFR5-M2-Bp-Cp).

| Alternative | Feature Groups | Net AAHUs | Total Project Cost | Incremental AACost | AAHU Incremental Output | Incremental AACost/AAH U | \$/AAHU |
|-------------|-------------------|--------------|--------------------------|-----------------------|-------------------------------|--------------------------------|---------|
| No Action | No Action | 0 | \$0 | \$0 | NA | NA | \$0 |
| 3 | BFR5 | 253 | \$3,584,000 | \$152,700 | 253 | \$603 | \$603 |
| 11 | BFR5-M2 | 283 | \$4,455,000 | \$36,900 | 30 | \$1,230 | \$669 |
| 35 | BFR5-M2-Bp | 320 | \$5,314,000 | \$50,200 | 37 | \$1,356 | \$749 |
| 43 | BFR5-M2- | 323 | \$6,171,000 | \$50,100 | 3 | \$16,700 | \$897 |
| | Вр-Ср | | | | | | |

Table 3. Results of CE/ICA for Best Buy Plans.

3.5.3 Comparison of Best Buy Alternatives

No-Action Alternative – This alternative was not chosen because it does not improve or maintain the ecosystem resources within the study area. This alternative would cost \$0. The continued highwater events would continue to reduce the habitat value provided in the study area. The existing study area provides 590 HUs, and is assumed to remain at this level over the next 50 years. This alternative does not meet any of the project objectives.

Alternative 3 (BFR5) – This alternative improves the aquatic ecosystem in Blue, Fisher, and Rice Lakes. While this alternative would be considered "worth it" with a low cost per AAHU of \$596, it failed to address study objectives in Continental Grain Marsh. Without a plug in the marsh, the system would continue to degrade, and it is likely that the new outlet channel would continue to widen and erode into Eagle Creek. For these reasons, Alternative 3 was deemed as not worth it by the Corps and the USFWS, and this alternative was eliminated.

Alternative 11 (BFR5-M2) – This alternative meets all of the project objectives and addresses problems in the entire study area, including Continental Grain Marsh. This alternative would cost approximately \$4.5 million and would result in a net gain of 283 AAHUs, at an average annual cost per average annual habitat unit of \$692/AAHU. The incremental output is 30 habitat units and the incremental average annual cost per average annual habitat unit is \$1,230. Alternative 11 was considered worth the investment as it met all project objectives and maximizes habitat benefits at a reasonable cost.

Alternative 35 (BFR5-M2-Bp) – Similar to Alternative 11 with the addition of a pump station at Blue Lake. This alternative meets the project objectives and provides a gain of 37 AAHU above Alternative 11. However, the additional habitat benefits provided by the Blue Lake pump station are minimal compared to the increase in annual O&M costs (\$35K/yr) for the sponsor. For these reasons, this alternative was eliminated.

Alterative 43 (BFR5-M2-Bp-Cp) – This alternative meets the project objectives and provides similar benefits as Alternative 11 and 35 with the addition of a pump station at Continental Grain Marsh. However, there were several downsides to this alternative. The cost of this alternative

was also higher than other alternatives for only minimal benefits achieved; the 3 additional habitat units for this increment cost approximately \$16K each. USFWS felt that this large increase O&M costs to maintain and operate two pump stations (\$52K/yr) could be better utilized in a different area and therefore was not worth the investment. This small increase in habitat units, without providing additional features, and at a much larger cost, was deemed not worth it, and this alternative was eliminated.

3.6 Plan Selection

Selecting the National Ecosystem Restoration (NER) plan requires careful consideration of the plan that meets planning objectives and constraints and reasonably maximizes environmental benefits while passing tests of cost effectiveness and incremental cost analyses, significance of outputs, completeness, effectiveness, efficiency, and acceptability.

3.6.1 National Ecosystem Restoration Plan

The alternative plan that reasonably maximizes the benefits in relation to cost and meets the overall planning objectives is Alternative 11 (BFR5-M2), tentatively selected as the National Ecosystem Restoration Plan (NER Plan). The \$669 per AAHU created by Alternative 11 is efficient in achieving the ecosystem restoration objectives and has been considered reasonable. For reference, HREPs yielding an average annual cost per AAHU of \$2,000 have generally been accepted as justified, with \$3,000 per AAHU accepted in some circumstances. These numbers have not been adjusted for inflation since they were developed in the early 1990s. These criteria have been used to justify construction of over \$59 million in habitat projects within the St. Paul District since the program began. The Tentatively Selected Plan – Alternative 11 is consistent with regional and State planning for the area.

The federal objective for water and related land resources planning is to contribute to national economic development consistent with protecting the Nation's environment, pursuant to national environmental statutes, applicable Executive Orders, and other federal planning requirements. Achievement of the federal objective is measured in terms of contribution to federal accounts intended to track the overall benefits of a given project.

3.6.2 Resource Agency Support

The USFWS supports Alternative 11 (BFR5-M2) over other alternatives (Appendix A – Correspondence & Coordination). The USFWS supports this plan over the other Best Buy plans as it meets all the project objectives, addresses the problems across the entire study area, and this alternative does not include the additional annual O&M costs of pump stations.

3.6.3 Project Cost

All of the project alternatives have a low cost/AAHU (less than \$1,000). While the incremental cost between Alternative 11 and 35 is minimal for each of the 7 additional habitat units, the annual O&M cost difference was not considered acceptable to the USFWS. The two Best Buy alternatives with pump stations (Alternative 35 & 43) are an added annual O&M cost of \$17-34K each year with only minimal increases in habitat benefits. The Corps and USFWS support the plan that maximizes habitat benefits, without the added O&M costs of pump stations.

3.6.4 Resource Significance

All of the action Best Buy alternatives demonstrate institutional and public significance as they meet goals and objectives of the Minnesota Valley National Wildlife Refuge and the multiagency coordination effort in maintaining a high quality ecosystem while avoiding adverse impacts. Review of technical importance for the best buy alternatives considered to be worth the investment, supported the selection of Alternative 11. Technical review can best be demonstrated using six criteria: scarcity, representativeness, status and trends, connectivity, limiting habitat, and biodiversity.

3.6.5 Risk and Uncertainty

Areas of risk and uncertainty have been analyzed and were defined so that decisions could be made with some knowledge of the degree of reliability of the estimated benefits and costs of alternative plans. Risk is defined as the probability or likelihood for an outcome. Uncertainty refers to a lack of knowledge about critical elements or processes contributing to risk or natural variability in the same elements or processes.

The team worked to manage risk in developing measures. The team used experience from past projects to identify potential risks and reduce uncertainty during plan formulation. The team developed measures by expanding on and referencing successful similar water level management work in the Upper Mississippi River (especially Long Meadow Lake, MN and Long Lake, WI), referenced the *UMRR Design Handbook* (USACE, 2012), and used best professional judgment. The team also had several meetings to conduct an Abbreviated Risk Analysis during which project risks were factored into project costs (Appendix I – Cost Engineering).

The primary risks identified for the Bass Ponds, Wetland, and Marsh study area included constructability risks and risks associated with climate change impacts to flow discharges.

Constructability – During the planning process it was discovered that two utilities (a 12" natural gas pipeline and a fiber optic conduit) were a potential risk due to the proximity to proposed structures (see utility map in Appendix H – Real Estate). The team revised the dredging plan to avoid the pipeline at the Interlake structure by only dredging on the eastern side and staying outside the 80 ft right of way. To manage risk with the fiber optic cable, the team had several meetings with USFWS and MnDOT to discuss a path forward. In order to manage construction of the Fisher Lake outlet structure, the team included costs associated with relocating the conduit within the LERRDs component of the cost estimate.

Flow Risks – An extensive H&H analysis was done to evaluate the existing flow regime and the probability of drawdown success. Since water levels cannot be managed successfully in the current condition, a with-project 80% chance for a 30 day drawdown is considered a very good outcome by the USFWS.

During the flow analysis, the team identified a water level management structure on the east end of Continental Grain Marsh, located on Cargill property. A preliminary inspection of the structure indicated that it was silted in and functioning as a plug. If this structure fails completely or is indeed passing flow, effectiveness of the proposed project plug and overflow structure would decrease significantly. The Cargill structure appears to have been in place before the loss of the beaver dam on the western end of the marsh and throughout the lifespan of the Continental Grain Marsh overflow structure that was installed as a part of the Rice Lake HREP. Throughout this time, this structure was not effecting the marsh water levels. The team is working on a Right-of-Entry with Cargill to officially survey the structure elevation and condition. Since this feature is acting as a plug and has been stable throughout time, the team believes there is a low risk of this structure failing.

Given that the adjacent Minnesota river is a dynamic system, post-construction monitoring and adaptive management would be used to address any unplanned outcomes of the Tentatively Selected Plan. None of the project measures (water level management structures) are believed to be burdened by significant risk or uncertainty regarding the eventual success of the proposed habitat.

3.6.6 Consistency with Corps Campaign Plan

The Corps has developed a Campaign Plan with a mission to "provide vital public engineering services in peace and war to strengthen our Nation's security, energize the economy, and reduce risk from disasters." This study is consistent with the Corps Campaign Plan by producing lasting benefits for the nation, by optimizing agency coordination, and by using innovative solutions in pursuit of a sustainable, environmentally beneficial, and cost-effective ecosystem restoration design.

3.6.7 Consistency with Corps Environmental Operating Principles

The Corps has reaffirmed its commitment to the environment by formalizing a set of Environmental Operating Principles (EOP) applicable to all of its decision-making and programs. The formulation of alternatives considered for implementation met all of the EOP principles.

The EOPs are: foster sustainability as a way of life throughout the organization; proactively consider environmental consequences of all Corps activities and act accordingly; create mutually supporting economic and environmentally sustainable solutions; continue to meet our corporate responsibility and accountability under the law for activities undertaken by the Corps, which may impact human and natural environments; consider the environment in employing a risk management and systems approach throughout the life cycles of projects and programs; leverage scientific, economic and social knowledge to understand the environmental context and effects of Corps actions in a collaborative manner; and employ an open, transparent process that respects views of individuals and groups interested in Corps activities. The EOPs were considered during the plan formulation and the Recommended Plan is consistent with the EPOs. The Tentatively Selected Plan promotes sustainability and economically sound measures by incorporating the most natural and least cost methods for restoring habitat for aquatic plants and bird species.

4 Assessment of Existing Resources and Environmental Consequences of the TSP

This chapter identifies the existing conditions of the resources for the Bass Ponds HREP study area and describes the environmental consequences of the alternatives considered compared to the no-action FWOP condition. The depth of analysis of the alternatives corresponds to the scope and magnitude of the potential environmental impact. This chapter provides the scientific and analytic basis for the comparison of alternatives and describes the probable consequences (impacts and effects) of each alternative on the selected environmental resources. The purpose of characterizing the environmental consequences is to determine whether the resources, ecosystems, and human communities of concern are approaching conditions where additional stresses will have an important direct, indirect, or cumulative effect (CEQ 1997).

The Tentatively Selected Plan (Alternative 11) and No-Action Alternative are the primary actions evaluated and discussed in this section. The full array of 'best buy' alternatives presented in Section 4 (No Action Alternative and Alternatives 3, 11, 35, and 43) were also considered for environmental consequences. However, these action alternatives involve many of the same restoration measures, and the type and degree of the adverse impacts, if any, to threatened and endangered species, environmental justice, geology and soils, invasive species, water quality, HTRW, historical and cultural resources, socioeconomic resources, aesthetics, noise, greenhouse gases, and air quality would not be appreciably different from those associated with the TSP. Due to the integrated format of this document, the benefits of the alternatives were assessed in the previous section (Section 3) through the development, evaluation, and selection

process. Therefore, only the effects of Tentatively Selected Plan and No-Action Alternative are discussed in detail below.

Summary of consequences: The Tentatively Selected Plan would result in positive long-term benefits to waterfowl as well as submergent and emergent aquatic vegetation in and around the Bass Ponds study area. No federally protected species would be negatively affected. Construction of the project would cause short-term adverse effects to water quality, air quality, aesthetics, wildlife habitat, and public use. Long-term benefits to habitats would far outweigh the short-term impacts. No negative social or economic impacts would result from the project. Environmental consequences of the proposed action are summarized in Table 4.

4.1 Water Resources

4.1.1 Water Quality

Water quality in the Lower Minnesota River Watershed has persistent problems with excess phosphorus, sediment, bacteria, and other contaminants, according to a 2017 report by the MPCA (MPCA 2017). The watershed covers 1,835 square miles of south-central Minnesota and includes 87 miles of the Minnesota River, from north of St. Peter, to its confluence with the Mississippi River. The watershed includes the Minnesota Valley National Wildlife Refuge, 133 lakes larger than 10 acres, 2,482 miles of tributaries to the Minnesota River, and the many metropolitan cities including, but not limited to, Bloomington, Prior Lake, Winthrop, Waconia, New Prague, and Le Sueur.

Land use is a major factor affecting water quality. In this watershed, land use ranges from rowcrop agriculture in the west to residential suburbs and urban industry in the northeast. More than 90% of the wetlands present prior to European settlement have been drained to accommodate cropland. The lack of wetlands prevents water retention on the landscape and leads to increased storm water runoff and discharges that can destabilize stream banks and increase sediment into the water. Similarly, in urban and suburban environments, impervious surfaces send huge volumes of water into storm drains and nearby bodies of water.

Impacts of the No-Action Alternative – No major changes to water quality would be expected.

Impacts of the Tentatively Selected Plan – The Tentatively Selected Plan would have temporary, short-term adverse impacts to water quality by increasing turbidity in the immediate project area where construction and excavation occur. Best Management Practices (BMPs) would be used to minimize impacts to water quality during construction.

4.2 Geology and Soil Substrate

The region surrounding the Bass Ponds area was glaciated extensively during the Pleistocene Epoch. Advancing and retreating glaciers laid down thick deposits of unsorted till and outwash sand that today form a hummocky, poorly-drained plain dotted with numerous marshes and small lakes. The glacial drift can reach a thickness of between 200 and 250 feet, and it overlies dolomitic limestone and sandstone of the Prairie du Chien and Jordan Formations.

The Glacial River Warren carved the wide valley of the present Minnesota River. Glacial River Warren carried large volumes of water discharging from the now-extinct Glacial Lake Agassiz located in western Minnesota and eastern North Dakota. Glacial River Warren cut deeply into bedrock, scouring and reworking an earlier valley filled with outwash, stratified drift, and till.

Episodic increases in flow caused Glacial River Warren to cut lower into the older valley, leaving remnants of higher channel bottoms as terraces. When Lake Agassiz eventually ceased to drain

to the south, local drainage formed the Minnesota River and established its present floodplain in the valley.

Three alluvial and bedrock terraces rise above the Minnesota River floodplain and form regionally prominent benches paralleling the river valley. The lower terrace is 30 to 50 feet above the floodplain, the middle terrace is 75 to 115 feet above the floodplain, and the upper terrace is between 120 and 180 feet above the floodplain. The walls of the river valley form a bluff that grades into a hummocky, poorly drained regional highland.

Impacts of the No-Action Alternative – No major impacts to geology and soils would be expected.

Impacts of the Tentatively Selected Plan – Minor impacts to geology and soils would be expected due to construction of project features. Construction of the water control structure and ditch plug at Continental Grain Marsh would replace native soils with impervious materials such as concrete and clay. These features would also impact the existing topography in relatively small areas within the project area. Replacement of existing water control structures at Blue, Fisher and Rice Lakes would have a minor impact on soils as they will mainly be constructed in existing footprints. Dredging channels near control structures will remove accumulated soils but leave the native soils in place. Construction of the access roads would replace native soils with geotextile material.

4.2.1 Hazardous, Toxic, and Radioactive Waste (HTRW)

A Phase I HTRW analysis was conducted in June 2018, in accordance with ER-1165-2-132, Water Resource Policies and Authorities HTRW Guidance for Civil Works Projects (see Appendix L – HTRW, for the full report). Based on the desktop search and on-site inspection, this assessment revealed that there were no recognized environmental conditions. Therefore, USACE does not recommend a Phase II assessment.

There are no known HTRW sites at the study area; therefore, there are no HTRW concerns with either the No-Action Alternative or the Tentatively Selected Plan.

4.3 Aquatic Resources

The dominant habitat types in the study area are lakes and wetland. The Corps (1987) defines a wetland as "areas that are inundated or saturated by surface or ground water at a frequency and duration sufficient to support, and that under normal circumstances do support, a prevalence of vegetation typically adapted for life in saturated soil conditions." While USACE did not conduct a full, detailed wetland delineation for the project area, the USFWS's National Wetland Inventory (NWI) has the majority of the study area identified as wetland (USFWS 2018c). Based on the NWI, the following wetland types may exist within the project area: seasonally flooded basin, shallow marsh, deep marsh, shallow open water, shrub-scrub, and forested.

Impacts of the No-Action Alternative – The aquatic resources in the study area have been adversely affected by the increased frequency and duration of high water events. These conditions have led to reduced aquatic plant diversity and habitat quality for migrating waterbirds. The No-Action Alternative would result in a continued degradation of wetland habitat.

Impacts of the Tentatively Selected Plan – Short-term negative impacts to aquatic resources, such as increased water turbidity may occur due to construction activities. Best management practices would be used to minimize effects to aquatic resources. Long-term beneficial impacts to aquatic vegetation would occur in the study area. The Tentatively Selected Plan would allow the refuge to quickly remove flood waters from the area each spring and conduct yearly

drawdowns to increase the density and distribution of aquatic plant species, ultimately improving habitat for migrating waterbirds.

4.4 Invasive Species

Vegetation data was collected on Blue Lake in 2012 and Fisher Lake in 2011. Based on the limited data available, it appears the project area is dominated by native species. However, small areas of reed canary grass, purple loosestrife and curly-leaf pondweed do exist. Baseline vegetation data will be collected prior to construction to better document existing conditions.

Impacts of the No-Action Alternative – Habitat in the project area will continue to degrade due to the frequency and duration of high water events and the failure of existing water control structures. As a result, the diversity of both native emergent and submergent aquatic vegetation will continue to decline. As native vegetation declines, non-native invasive species may become dominant. High water events also make the area difficult to access which would hinder any management activities that could take place.

Impacts of the Tentatively Selected Plan – The Tentatively Selected Plan would allow the refuge to conduct yearly drawdowns which would increase the density and distribution of native aquatic plant species. With a dense and robust native plant community, invasive species are less likely to establish or spread within the project area.

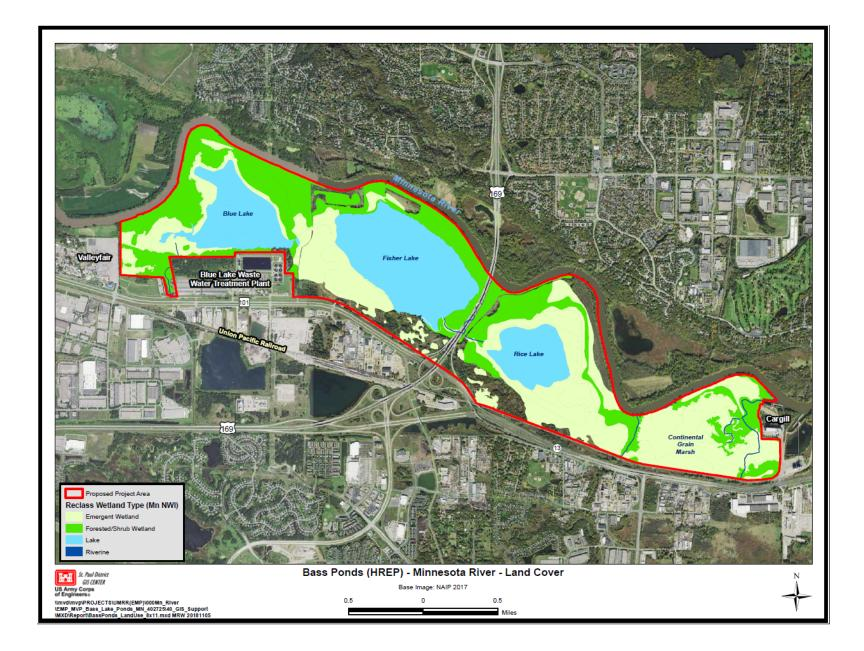


Figure 13 Land Cover Types in the Study Area

4.5 Fish and Wildlife

The diverse habitat types within the Minnesota Valley National Wildlife Refuge support a large number of wildlife species. Dominant species in the area include waterfowl, wading birds (herons, egrets, and rails), pheasant, white-tailed deer, muskrat, raptors, and songbirds. There have been 275 species of birds recorded within the river valley during migration, 100 of which nest within the refuge. An active bald eagle nest is located on the southeast portion of Fisher Lake.

The refuge is also home to forty-nine species of fish. Many of the lakes adjacent to the Minnesota River, including Blue, Fisher and Rice, have water depths less than 5 feet and are prone to winter kills which limits their fishery potential.

Impacts of the No-Action Alternative – Wetland wildlife would be negatively impacted through the continued degradation of ecosystem structure and function within the study area. The continued frequency and duration of high water conditions would result in a less diverse aquatic plant community which would result in fewer waterfowl and other wildlife utilizing the area.

Impacts of the Tentatively Selected Plan – The proposed project would have a minor and temporary effect on fish and wildlife species during construction. However following construction, the project will have a positive long-term effect on wildlife such as waterfowl, shorebirds, turtles, beavers, fish, muskrats and other wildlife species that would utilize the project area.

4.5.1 Federally Threatened and Endangered Species

USACE consulted the USFWS Information for Planning and Consultation (IPaC) website on 19 September 2018 to identify the potential presence of federally listed threatened and endangered species within the defined project action area. USFWS listed the northern long-eared bat (*Myotis septentrionalis*; NLEB) and rusty patched bumblebee (*Bombus affinis*; RPBB) for the action area.

NLEB is a medium-sized bat that hibernates in caves and mines in the winter and in the summer roosts singly or in colonies under the bark or in cracks and crevices of trees. NLEB is relatively widespread, and USFWS lists NLEB as a threatened species because a fungal pathogen causeing white-nose syndrome is sharply reducing populations. There are no known NLEB maternity roost trees or hibernacula in the project area (USFWS 2018a).

RPBB inhabit grasslands with flowering plants from April through October, use underground and abandoned rodent cavities or clumps of grasses above ground as nesting sites and undisturbed soil for hibernating queens to overwinter. The project area consists of saturated soils that RPBB would not use for nesting or overwintering. Vegetation in the project area does consist of flowering wetland plants that RPBB could use as a food source; however, the project area is in the "low potential" area for RPBB (USFWS 2018b).

Impacts of the No-Action Alternative – No impacts to NLEB or RPBB would be expected.

Impacts of the Tentatively Selected Plan – The project may affect but is not likely to adversely affect NLEB. Trees will need to be removed to allow construction equipment access to the project features. The Corps will implemented the FWS 4(d) Rule streamline consultation process. If FWS does not respond within the 30 days, no further consultation is required.

There will be no effect to RPBB. The RPBB likely uses the project area for foraging only and no removal of floral resources is anticipated. Construction will also occur in the winter when RPBB is hibernating and flowering plants have senesced.

4.5.2 Minnesota State Listed Species

Even though there are no documented records of Minnesota state-listed species in the study area, the Minnesota DNR Natural Heritage Information System Rare Features Database (NHIS) identified 22 species within a one mile radius of the project area. Of the 22 species identified, only two may have the potential to occur at the site due to the presence of suitable habitat conditions. These species include the Blanding's turtle and edible valerian (plant species). From all available information, neither of these species are believed to occur in the study area. However, if any of these species are identified during the project lifetime, the Corps would conduct necessary consultations with State fish and wildlife personnel.

No major impact to Minnesota state-listed species would be expected for the no-action alternative or Tentatively Selected Plan.

4.6 Air Quality

The U.S. Environmental Protection Agency is required by the Clean Air Act to establish air quality standards that primarily protect human health. These National Ambient Air Quality Standards (NAAQS) regulate six major air contaminants across the U.S. When an area meets criteria for each of the six contaminants, it is called an "attainment area" for the contaminant; those areas that do not meet the criteria are called "nonattainment areas." Scott County is classified as an attainment area for each of the six contaminants and is therefore not a region of impaired ambient air quality (EPA 2018). This designation means that the project area has relatively few air pollution sources of concern.

Impacts of the No-Action Alternative – The No-Action Alternative would have no impacts to air quality.

Impacts of the Tentatively Selected Plan – Minor, temporary increases in airborne particulates are anticipated as a result of mobilization and use of construction equipment. Frequent inspections of construction equipment will be made during construction to ensure they are properly functioning and do not release unnecessary amounts of emissions.

4.7 Noise

Impacts of the No-Action Alternative - No change in noise levels would be expected.

Impacts of the Tentatively Selected Plan – The construction of the Tentatively Selected Plan would generate a temporary increase in noise levels associated with heavy equipment. This may lead to temporary displacement of some wildlife species and decreased recreational use; however, no long-term impacts would be expected.

4.8 Cultural Resources

The Minnesota River has been a focus of human use and occupation for thousands of years as evidenced by the many archaeological sites associated with the diverse landscape settings of the river valley. A total of 24 historic properties are recorded within one mile of the project area, however, no historic properties have been identified within the project area.

USACE conducted preliminary deep soil testing at Continental Grain Marsh. USACE has also sought information from appropriate American Indian tribes pertaining to any properties of cultural or religious importance that may exist within the area of potential effects for the project. The preliminary survey as well as the tribes contacted have not identified any historic properties. See Appendix M – Cultural Resources for additional discussion.

Impacts of the No-Action Alternative – No impact to cultural resources would be expected.

Impacts of the Tentatively Selected Plan – Surface reconnaissance and limited deep site testing within the project area indicate that the tentatively selected plan would preliminarily have no impacts to historic properties. There would be no permanent indirect effects to proximal recorded historic properties.

4.9 Socioeconomic Setting

The study area is located within Scott County, Minnesota. As of the 2010 U.S. Census, the population of Scott County was 129,928, and the Census expects the county to have grown to 145,827 by July 2017 (https://www.census.gov/quickfacts/scottcountyminnesota). The largest racial/ethnic groups are White (85.6 percent) followed by Black (4.5 percent) and American Indian (1.1 percent). In 2014, the median household income of Scott County residents was \$90,198; however, 5.5 percent of Scott County residents live in poverty.

Impacts of the No-Action Alternative – Minor long-term adverse effects to socioeconomic resources would be expected. Human use of the project area would likely continue to decline as the ecosystem resources degrade. High water events limit access and recreational use of the area. Also, as aquatic plant diversity decreases, the number and diversity of waterfowl utilizing the area would also decrease resulting in fewer hunters using the area.

Impacts of the Tentatively Selected Plan – The Tentatively Selected Plan would have no measurable impacts on community cohesion; property values; industrial growth; or privately owned farms. The increase in recreational use would likely increase community, regional, and business growth; and tax revenues. In the long-term, habitat improvement would increase wetland wildlife and aquatic plant diversity. This would, in turn, increase outdoor recreational opportunities including bird watching, hunting, and fishing. In the short-term construction activities would likely disturb recreational activities, but would also create short-term employment opportunities.

4.9.1 Recreation and Aesthetics

The natural character of this area within the refuge contributes to its recreational and aesthetic desirability. Blue, Fisher and Rice Lakes are located in an area of the refuge that is open to the public. Recreational activities include wildlife viewing, hiking, biking, cross-country skiing, shore fishing and hunting (waterfowl, deer and other upland game). Continental Grain Marsh is not open to the public.

Impacts of the No-Action Alternative – A long-term decline in recreation and aesthetics may occur due to degrading habitat and declining wildlife populations resulting in minor adverse landscape changes. High water events also make the project area inaccessible which would limit the number of visitors to the project area each year.

Impacts of the Tentatively Selected Plan – Short-term impacts would occur with construction equipment and soil disturbance. In the long-term, recreational and aesthetic resources would improve as a result of a more diverse aquatic plant community (emergent and submergent) and increased populations of waterfowl and waterbirds utilizing the area during fall migration.

4.10 Environmental Justice

An evaluation of environmental justice impacts is mandated by Executive Order 12898, Federal Actions to Address Environmental Justice in Minority Populations and Low-Income Populations (February 11, 1994). This Executive Order directs federal agencies to identify and address, as

appropriate, disproportionately high and adverse health or environmental effects of its programs, policies, and activities on minority and low-income populations.

For the Bass Ponds HREP, there are no communities in the project area that would be impacted by the project. Therefore, there are no concerns with environmental justice for either the noaction alternative or the tentatively selected plan.

4.11 Greenhouse Gases

Carbon dioxide (CO_2) is the primary greenhouse gas emitted from human activities, chiefly through combustion of fossil fuels (EPA 2015). Greenhouse gases absorb reflected energy from the sun and warm Earth's atmosphere. Increases in greenhouse gases have resulted in measurable warming of the Earth's surfaces and ultimately changes to some ecosystems. Wetlands are able to reduce the amount of CO_2 in the atmosphere by sequestering the gas during photosynthesis and returning oxygen to the atmosphere as a byproduct.

Neither the No-Action Alternative nor the Tentatively Selected Plan would impact greenhouse gases as no new wetlands will be created.

| Alternative | Secti No A | | 4 of | the C | lear | n wat | ter Ac | | tivolu | Sol | ootod D | on (A | 1+ 1 1 | |
|--|---------------|-------|------|-------|------|-------|--------|---|--------|----------|---------|-------|--------|--|
| Alternative | | EFICI | ΔIa | | | VER | SE | Tentatively Selected P BENEFICIAL ^a | | | | /ERS | | |
| PARAMETER | +++ | ++ | + | 0 | - | | | +++ | ++ | + | 0 | - | | |
| A.SOCAL EFFECTS | | | | - | | | | | | | | | | |
| 1. Noise Levels | | | | X | | | | | | | | ST | | |
| 2. Aesthetic Values | | | | | | x | | | | | | ST | | |
| 3. Recreational Opportunities | | | | | X | | | | x | | | ST | | |
| 4. Transportation | | | | X | | | | | | | X | 01 | | |
| 5. Public Health and Safety | | | | X | | | | | | | X | | | |
| 6. Community Cohesion | | | | | | | | | | | | | | |
| (Sense of Unity) | | | | X | | | | | | | X | | | |
| 7. Community Growth & Development | | | | X | | | | | | | x | | | |
| 8. Business and Home Relocations | | | | X | | | | | | | X | | | |
| 9. Existing/Potential Land Use | | | | X | | | | | | | X | | | |
| 10. Controversy | | | | X | | | | | | | X | | | |
| B. ECONOMIC EFFECTS | | | | | | | | | | | | | | |
| 1. Property Values | | | | X | | | | | | | x | | | |
| 2. Tax Revenue | | | | X | | | | | | | X | | | |
| 3. Public Facilities and Services | | | | X | | | | | | | X | | | |
| 4. Regional Growth | | | | X | | | | | | | X | | | |
| 5. Employment | | | | X | | | | | | | X | | | |
| 6. Business Activity | | | | X | | | | | | | X | | | |
| 7. Farmland/Food Supply | | | | X | | | | | | | X | | | |
| 8. Commercial Navigation | | | | X | | | | | | | X | | | |
| 9. Flooding Effects | | | | X | | | | | | | X | | | |
| 10. Energy Needs and Resources | | | | X | | | | | | | X | | | |
| C. NATURAL RESOURCE EFFECTS | | | | | | | | | | | | | | |
| 1. Air Quality | | | | Х | | | | | | | | ST | | |
| 2. Terrestrial Habitat | | | | | | X | | | X | | | ST | | |
| 3. Wetlands | | | | | | X | | | X | | | ST | | |
| 4. Aquatic Habitat | | | | | | X | | | X | | | ST | | |
| 5. Habitat Diversity and Interspersion | | | | | | X | | | X | | | ST | | |
| 6. Biological Productivity | | | | | | X | | | | | | ST | | |
| 7. Surface Water Quality | | | | X | | | | | | | | ST | | |
| 8. Water Supply | | | | X | | | | | | | X | 01 | | |
| 9. Groundwater | | | | X | | | | | | | X | | | |
| 10. Soils | | | | X | | | | 1 | | | | ST | | |
| 11. Threatened or Endangered | | | - | | | | | | | <u> </u> | | | | |
| Species | | | | X | | | | | | | Х | | | |
| D. CULTURAL RESOURCE | 1 | | | | | | | 1 | | | | | | |
| EFFECTS | | | | | | | | | | | | | | |
| 1. Historic Architectural Values | | | | X | | | | 1 | | | TBD | | | |
| 2. Pre- & Historic Archeological | | 1 | 1 | | 1 | | | 1 | 1 | | | | | |
| Values | | | | X | | | | | | | TBD | | | |

Table 4: Environmental Assessment Matrix for Proposed Project

^aBeneficial: '+++' = significant; '++' = substantial; '+' = minor. ^bAdverse: '---'= significant; '--' = substantial; '-' = minor. '0' = No effect. X = Long-term effects; ST = Short-term effects, TBD = to be determined.

5 Cumulative Effects

Cumulative effects are changes to the environment that are caused by an action in combination with other past, present, and reasonably foreseeable actions. The actions evaluated for cumulative effects in this section include those associated with the No-Action Alternative and the Tentatively Selected Plan. Cumulative effects are studied to enable the public, decision–makers, and project proponents to consider the "big picture" effects of a project on the community and the environment. In a broad sense, all impacts on affected resources are probably cumulative; however, the role of the analyst is to narrow the focus of the cumulative effects analysis to important issues of national, regional, or local significance (CEQ 1997).

The Council on Environmental Quality (CEQ) issued a manual entitled Considering Cumulative Effects Under the National Environmental Policy Act (1997). This manual presents an 11 step procedure for addressing cumulative impact analysis. The cumulative effects analysis for the Bass Ponds HREP followed these 11 steps as shown in Table 5. The following subsections are organized by the three main components–scoping, describing the affected environment, and determining the environmental consequences.

| Component | Steps |
|--|--|
| Cooping | 1. Identify resources |
| Scoping | 2. Define the study area for each resource |
| | 3. Define the time frame for analysis |
| | Identify other actions affecting the resource |
| Describing the Affected Environment | 5. Characterize resource in terms of its response to change and |
| Describing the Affected Environment | capacity to withstand stress |
| | 6. Characterize stresses in relation to thresholds |
| | 7. Define baseline conditions |
| Determining the Environmental Consequences | 8. Identify cause-and-effect relationships |
| Determining the Environmental Consequences | 9. Determine magnitude and significance of cumulative effects |
| | 10. Access the need for mitigation of significant cumulative effects |
| | 11. Monitor and adapt management accordingly |

Table 5: CEQ's Approach for Assessing Cumulative Effects

An environmental evaluation in accordance with NEPA (42 USC 4331) has been conducted for the No-Action Alternative and the Tentatively Selected Plan. To maintain brevity, the cumulative effects discussion does not include those parameters where the broad-scale impacts are negligible.

As specified by 33 CFR Part 320.4(a)-(r) of the Clean Water Act, the categories of impacts in Table 4 were reviewed and considered in arriving at the final determination. In accordance with Corps of Engineers regulations (33 CFR 323.4(a)(2)), a Section 404(b)(1) evaluation has been prepared and is included in Appendix B of this report. A Finding of No Significant Impacts (FONSI) is attached at the end of the report. If determined appropriate, the FONSI will be signed by the District Commander after the Final Report is approved by the MVD Division Commander.

The primary natural resources of the study area and its surroundings are described in Chapter 0 of this report. Additional descriptions of the ecological effects and benefits associated with the No-Action Alternative and the Tentatively Selected Plan can be found in Chapter 5 and Appendix D – Habitat Evaluation Procedure of this report.

5.1 **Programmatic Cumulative Effects**

Only two UMRR and Operation & Maintenance (O&M) projects have been constructed in the Minnesota River (Table 6).

| Project | Year construction completed/proposed for construction | Acres affected (est) |
|------------------|---|----------------------|
| Long Meadow Lake | 2006 | 2340 |
| Rice Lake | 1998 | 807 |
| Total | | 3147 |

Table 6. Past, existing, and potential future ecological restoration projects in the Minnesota River

5.2 Cumulative Effects to Wetlands

No-Action Alternative – The cumulative impact to wetlands in the area would be relatively minimal with the no-action alternative. The wetlands would likely continue to degrade within this area of the refuge. The diversity and cover of emergent and submergent aquatic vegetation would continue to decrease resulting in fewer waterfowl and waterbirds utilizing the area.

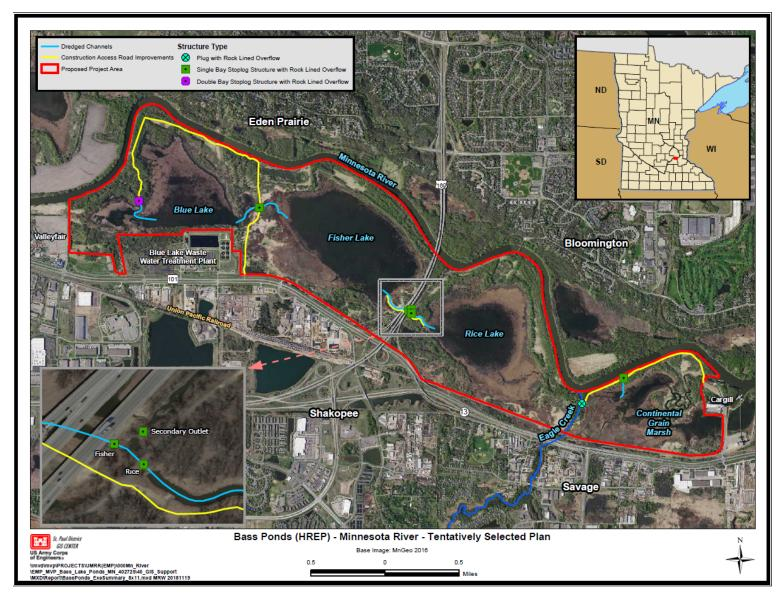
Tentatively Selected Plan – The Tentatively Selected Plan would enhance over 1,000 acres of wetland within the Refuge. By installing water control structures, water levels within the project area will be able to be managed long-term to off-set the negative impacts that climate and land-use changes have on the immediate area. Having high quality wetland habitat is beneficial for plant and animal communities, especially in a large, metropolitan area of the state.

6 Tentatively Selected Plan

The results of the NEPA analysis, incremental cost analysis, P&G criteria evaluation, and habitat evaluation were all considered in the decision-making process along with other factors including physical features on the site, management objectives, critical needs of the region, and ecosystem needs. The Bass Ponds planning team concluded that the alternative plan that best meets the objectives is Alternative 11 (BFR5-M2). This alternative is cost-effective and justified as a "Best Buy" plan.

Alternative 11 was identified by the PDT as the NER Plan and is the Tentatively Selected Plan, and is supported by the Project Sponsor, USFWS (Appendix A – Correspondence & Coordination). The plan would enhance a complex of 3 lakes and a marsh through six water level management structures and an earthen plug (Figure 14).

Construction, operation, maintenance, repairs, rehabilitation, and replacement considerations are discussed in this section. The project schedule and initial cost estimates are provided. The project has been developed to a detailed feasibility level of design. Further details will continue to be refined in the Plans & Specifications (P&S) Stage.





6.1 Plan Features

Each of the proposed project features are related to water level management and contribute to meeting all three of the study objectives (increasing diversity of emergent and submergent aquatic plant species, and providing habitat for waterbirds) and are described in Table 7 below.

| Features | Description |
|--|---|
| Stoplog Structures - Double Bay Stoplog (Blue Lake) - Single Bay (All other sites) | The stoplog structures improve habitat conditions by providing the ability and capacity to drawdown all 3 lakes and marsh, as well as fill Fisher and Rice Lakes from upstream sources. The structures consist of 5'x6' concrete bays with road crossings overtop. |
| Rock-lined overflow structure | The rock-lined overflow feature would be built around the stoplog structures. During high-flows, water would pass through the overflow channel first, preventing scour/damage to the stoplog structure itself. |
| Ditch Plug | A ditch plug constructed of compacted soil and armored by engineered rock at the eroded channel on the west side of Continental Grain Marsh. |
| Access Dredging | Access dredging up- and down-stream of the stoplog structures would improve hydraulic conveyance to and from the structures to provide control of water elevations between the lakes and marsh. Dredged soil will be hauled to the adjacent landfill. |
| Construction Access Roads | Construction access roads would provide improved, maintainable access to the stoplog structures and ditch plug. Roads would be excavated and constructed to existing topography. |

Table 7: Summary of Main Project Features

The Corps has constructed many water level improvement structures to improve habitat on the Upper Mississippi over the past few decades. Many of the features and recommendations have been denoted in the Corps' *Upper Mississippi River Restoration Program - Environmental Design Handbook, December 2012.* This document was used to insure structure dimensions and design criteria were in general agreement with currently accepted design characteristics. Figure 15 is an aerial image taken in Pool 7 that shows a stoplog structure with a rock-lined overflow constructed by the Corps as part of a habitat improvement project.

The proposed rock-lined overflows for the Bass Ponds HREP would be similar. See Appendix I – Civil Drawings, for details.

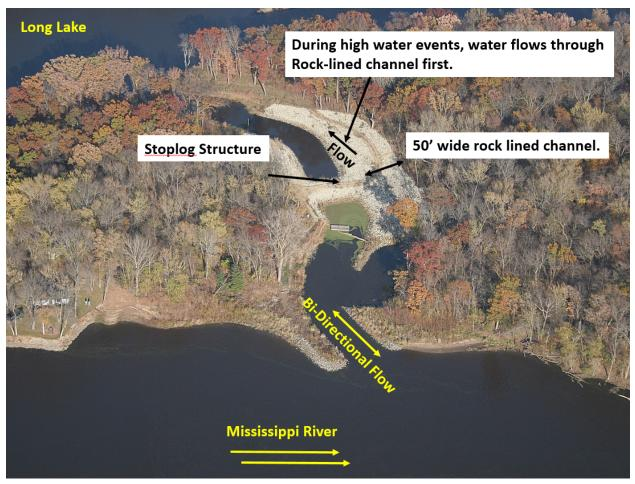


Figure 15: Example of rock-lined channel constructed by the Corps for the Long Lake project.

6.2 Design Considerations

The Project has been developed to a feasibility level of design (Table 8, Table 10). Design details are included in Appendix I – Civil Drawings and Appendix J – Structural Engineering. As with all feasibility level studies, these details will be refined in the Plans and Specifications (P&S) Stage.

6.2.1 Control Structures

The control structures would improve habitat conditions by providing the ability to raise, lower and/or maintain the Blue, Fisher and Rice Lake water levels. Analysis indicated that it would be more feasible to replace the existing, metal, failed, impractical structures with rectangular concrete stop log structures. Hydraulic analysis indicated that one rectangular culvert would suffice to meet requirements to allow floodwaters out of the lakes in a timely manner. The structure at Blue Lake was designed as a double-bay largely due to the high O&M at this location. The structures were designed as a 5' wide by 6' tall concrete box culvert with aluminum stoplogs (Appendix J – Structural). Setting the control structure invert elevation 693.0 ft (NAVD88) would allow for opportunities to better manage water levels in the three lakes.

The marsh will also have a control structure constructed to provide the ability to raise, lower and/or maintain the Continental Grain Marsh water levels. This control structure will be located

at an existing swale/crossing (Figure 14). Hydraulic analysis indicated that one rectangular culvert would suffice to meet requirements to allow floodwaters out of the marsh in a timely manner. Setting the control structure invert elevation 693ft (NAVD88) would allow for opportunities to better manage water levels in the marsh (Table 8).

| Structure Location | From | То | Top Elevation | Bottom Elevation | Invert Elevation |
|-----------------------|-----------------|-----------------|------------------|---------------------|---------------------|
| Blue Lake | Blue Lake | Minnesota River | 700.00 | 691.75 | 693.00 |
| Interlake | Blue Lake | Fisher Lake | 702.00 | 691.75 | 693.00 |
| Fisher lake | Fisher lake | Channel | 701.00 | 691.75 | 693.00 |
| Rice Lake | Rice Lake | Channel | 704.60 | 691.75 | 693.00 |
| Secondary Outlet | Channel | Minnesota River | 701.00 | 691.75 | 693.00 |
| Con Grain Marsh | Con Grain Marsh | Minnesota River | 701.50 | 691.75 | 693.00 |

Table 8: Top and Bottom Elevations of Stoplog Structures in the Tentatively Selected Plan

6.2.2 Channel Dredging

To permit the drawdown of the lakes, channel dredging would extend from the control structure to a low point of each lake/marsh. The channel will be dredged on the upstream sides of the structures with the exception of the Interlake structure. The Interlake structure will be dredged on both the upstream and downstream sides. The channel would have a 10 ft bottom width, with 1V:4V side slopes. The channel would be excavated to a depth of 692.5ft (NAVD88). The dredge locations and approximate lengths of the dredged channels are listed in Table 9 below. No dredging is needed on the downstream sides of the Blue and Secondary structure due to the sufficient existing channel depth of 692.5 feet or lower. Dredged soil will be hauled to the adjacent landfill.

| Location | Dredge Location | Dredged Channel Length |
|----------------------------|-------------------------|------------------------|
| Blue | Upstream | 1620 |
| Interlake | Upstream and Downstream | 2400 |
| Fisher | Upstream | 1380 |
| Rice | Upstream | 1190 |
| Continental Grain Upstream | | 720 |

Table 9: Tentatively Selected Plan: Channel Dredging

6.2.3 Ditch Plug

A ditch plug constructed of compacted soil and armored by engineered rock at the eroded channel on the west side of Continental Grain Marsh. The top of the ditch plug will be set at 700.5 feet which makes the plug flush with the existing adjacent land. The side slopes for the ditch plug are 1V:4H on the upstream and downstream sides, respectively.

6.2.4 Rock-lined Overflow Structures

The rock-lined overflow feature would be built around the stoplog structures. During high-flows, water would pass through the overflow channel first, minimizing the chance of scour/damage to the stoplog structure itself. The structure overflow channels will be approximately 20 feet wide with 24" of R80 riprap. The size and depth of the rock was determined using the potential average velocities over the rockoverflow channel.

The ditch plug at continental grain marsh described above will be more substantial because this channel is designed to pass zero flow unlike the control structures. This rock overflow will be 50 feet wide at a top elevation of 699 feet. The riprap layer will be 24 inches thick at R80 sizing.

6.2.5 Construction Access Roads

Construction access roads would provide improved, maintainable access to the stoplog structures and ditch plug. Roads would be graded so that drainage occurs with minimal encroachment in the floodway and would be excavated and constructed to existing topography. The location of the access road can be viewed in Figure 14. The approximate length of access road throughout the study area is 18,500 feet.

6.3 Design Quantities

Design quantities are based on topographical and bathymetry surveys performed by the Corps in June, 2018. The surveys were performed for the project areas near Blue Lake, Fisher Lake, Rice Lake, and Continental Grain Marsh. Vertical Control for the surveys is NAVD 88 and Horizontal Control is NAD 83-MN SPCS-South Zone.

Estimated quantities for the TSP are summarized in Table 10.

| Feature Type | Location | Feature name | Fill quantity (yd³) | Dredged quantity (wet) (yd³) | Top elevation (msl ft) |
|---------------------------------|-----------------|--------------|---------------------------|------------------------------------|------------------------------|
| Channel Dredging | Blue Lake | BD | N/A | 810 | N/A |
| Water Level Contro Structure | Blue Lake | WLC-B | N/A | N/A | 699.0 |
| Access Road | Blue Lake | AR-B | 6,240 | N/A | VARIES |
| Channel Dredging | Fisher Lake | FD | N/A | 2,745 | N/A |
| Water Level Contro Structure | I Fisher Lake | WLC-F | N/A | N/A | 699.0 |
| Access Road | Fisher Lake | AR-F | 650 | N/A | VARIES |
| Channel Dredging | Rice Lake | RD | N/A | 1,545 | N/A |
| Water Level Contro Structure | Rice Lake | WLC-R | N/A | N/A | 699.0 |
| Access Road | Rice Lake | AR-R | 650 | N/A | VARIES |
| Channel Dredging | Interlake | ID | N/A | 3,808 | N/A |
| Water Level Contro Structure | l Interlake | WLC-I | N/A | N/A | 699.0 |
| Access Road | Interlake | AR-I | 1,560 | N/A | VARIES |
| Channel Dredging | Con Grain Marsh | CD | N/A | 1,094 | N/A |
| Water Level Contro Structure | Con Grain Marsh | WLC-C | N/A | N/A | 699.0 |
| Ditch Plug | Con Grain Marsh | DP-C | 937 | N/A | 700.5 |
| Access Road | Con Grain Marsh | AR-C | 3,640 | N/A | VARIES |
| Total | | | 13,677 | 10,002 | |

Table 10. Estimated quantities (cubic yards) and footprints (acres) of material for the Tentatively Selected Plan.

6.4 Construction Implementation

How structures are constructed is generally left to the discretion of the contractor. The contractor is responsible for providing the finished product (the structures as designed) in a manner best suited to their operation, and without causing environmental damage.

The contractor would be allowed to use available technologies, so long as they are able to meet all the other conditions, including any necessary State permits and/or water quality certifications.

Rock and fill material utilized for the rock-lined overflows, can be trucked to the sites.

Generally, a balance must be struck to provide reasonable access for the construction while minimizing the environmental disturbances associated with the dredging and construction. Contractors are allowed to request alternate access routes. These requests would be evaluated on a case-by-case basis for approval and may require additional environmental review.

6.4.1 Construction Restrictions

Construction restrictions could be applied for any number of reasons. Restrictions are generally applied in the construction of habitat projects to minimize the adverse effects of construction and to protect valuable habitats. The following are the basic construction restrictions that would likely be applied in the construction of the project features.

Access Dredging – Preliminary analysis has indicated that access dredging to the Interlake Structure is limited to only the east side due to a 12" natural gas pipeline.

Bald Eagles – In general, project activities will not be allowed within 660 feet of an active bald eagle nest during the nesting season. If construction activities would involve loud noises, a $\frac{1}{2}$ mile buffer zone would be required during this period.

6.4.2 Construction Schedule

The length of the schedule was determined to allow the contractor to construct during low water conditions and/or winter construction starting in 2019/2020. The project duration is assumed to be 2-years to complete the construction.

6.4.3 Permits

This document will be distributed for public review and comment in compliance with NEPA. USFWS – the state-designated Responsible Governmental Unit (RGU) – will concurrently ensure compliance with the Minnesota Environmental Protection Act. This will be accomplished by distributing the report for review as an Environmental Assessment Worksheet. An application for a Public Waters Work Permit from the state of Minnesota will be submitted. Clean Water Act Section 401 water quality certification from the State of Minnesota will be requested by the Environmental Compliance Branch of the Corps, based upon the Finding of Compliance of the 404(b)(1) evaluation in Appendix B – Clean Water Act. The proposed fill activity would comply with State water quality standards and it is not anticipated that the proposed project would violate Minnesota prior to project construction. The St. Paul District has determined that the proposed activity is in compliance with all environmental laws and regulations, including the Endangered Species Act, Clean Water Act, NEPA, and Bald and Golden Eagle Protection Act.

6.5 Operation, Maintenance, Repair, Rehabilitation, and Replacement

The estimated annual maintenance costs are presented in the Cost Estimate section. Repair, rehabilitation and replacement considerations may extend outside the 50-year period of analysis. The USFWS is expected to operate and maintain the project until it is no longer authorized.

Upon completion of construction, the USFWS would accept responsibility for the project in accordance with Section 107(b) of the Water Resources Development Act of 1992, 33 USC SS 652(e)(7)(A). The operation, maintenance, repair, rehabilitation, and replacement (OMRR&R) responsibilities of the USFWS will be addressed in a Memorandum of Agreement for the project.

The purpose of assigning Operations, Maintenance, Repair, Rehabilitation, and Replacement (OMRR&R) costs is to ensure commitment and accountability by the project partner. The project features require regular attention in order to manage water levels. The present value and estimated average annual OMRR&R costs for USFWS are estimated to be \$18,000 annually. USFWS, if a project partnership agreement is executed, would be responsible for 100 percent of the operation and maintenance of the project features.

Operation and maintenance would be similar to that undertaken by the project partner for dayto-day management of wildlife areas and other public use areas. The maintenance actions anticipated would be wildlife management activities such as inspections, monitoring water levels, and management of stoplogs. The project sponsor may need to coordinate proposed maintenance activities with nearby stakeholders such as the MnDOT and the Blue Lake Waste Water Treatment Plant.

6.6 Project Cost Summary

After a Tentatively Selected Plan was identified using preliminary costs, a more detailed cost estimate was completed for the plan. The detailed estimate of the project design and construction costs is provided in Appendix I – Cost Estimate; however due to the sensitivity of providing this detailed cost information which could bias construction contract bidding, this material will be omitted in the public document. Quantities and costs may vary during final design.

Table 11 shows the estimated cost by account. The costs are expressed as Project First Costs and include construction, contingencies, engineering, planning, design, and construction management. The Project First Costs are the project costs at the effective price level of October 2019.

| Account | ltem | Cost (\$) | Contingenc y (%) | Contingenc y (\$) | Project First Cost (\$) |
|---------|--|-----------|---------------------|----------------------|-------------------------------|
| 1 | LERRDs (not incl. Real Estate Acquisition) | \$48 | 25 | \$12 | \$60 |
| 2 | Relocations (Utilities) | \$40 | 25 | \$10 | \$50 |
| 6 | Construction | \$2,812 | 30 | \$857 | \$3,669 |
| 30 | Planning, Engineering, and Design (PED) | \$596 | 30 | \$182 | \$778 |
| 30 | Adaptive Mgmnt (3%) | \$84 | 30 | \$26 | \$110 |
| 30 | PED (Real Estate Acquisition) | \$4 | 25 | \$1 | \$5 |
| 31 | Construction Mgmt | \$351 | 30 | \$107 | \$458 |
| | Total | \$3,935 | 30 | \$1,194 | \$5,129 |

Table 11. Tentatively Selected Plan Project First Cost (\$000)

*Numbers have been rounded to nearest thousand; Totals may not add due to rounding.

A cost summary is included in Table 12. Annual operation and maintenance costs are estimated at \$18,200 per year. Annual O&M costs for the water level management structures include adjusting stoplogs, debris removal, and maintenance.

A more refined cost estimate will be done on the final Recommended Plan using the Micro-Computer Aided Cost Estimating System (MCACES), and Total Project Cost System (TPCS) to determine Present Value costs.

| ltem | Cost |
|-----------------------------|-------------|
| Total Project First Cost | \$5,128,578 |
| IDC (2 year construction) | \$148,000 |
| Total Project Cost | \$5,276,578 |
| Average Annual Project Cost | \$200,200 |
| Annual O&M | \$18,200 |
| Total Average Annual Cost | \$218,400 |
| AAHU Gain | 283 |
| Total AA Cost / AAHU | \$772 |

Table 12: Cost Summary Table for Tentatively Selected Plan

6.7 Real Estate Considerations

The land surrounding Blue, Fisher, and Rice Lakes is owned by the sponsor, USFWS (see Figure 1). The east end of Continental Grain Marsh is owned by Cargill.

The project will be constructed in waters owned and managed by the sponsor, with the underlying land owned by the sponsor as well. The Tentatively Selected Plan accounts for the potential relocation of a fiber optic cable located at the proposed Fisher Lake outlet structure.

The exact staging area for construction will be determined during development of plans and specifications.

6.8 Project Performance (Monitoring and Adaptive Management)

The project performance assessment will allow measurement of differences from baseline conditions for key biological factors. This should allow a quantitative determination of improvement and assessment of whether features are functioning as intended. Adaptive management allows for the modification of drawdowns regimes, vegetation management features and/or documentation of the lessons learned when the functionality of the project is determined insufficient. Monitoring activities to evaluate each of the projects goals and objectives are described in Appendix K along with any documentation or adjustments required for underperforming features through adaptive management.

The Corps is responsible for determining ecological success for the ecosystem restoration projects it constructs. Cost-shared monitoring and adaptive management may extend for up to 5 years following project completion. The USFWS will be responsible for providing the waterbird and vegetation monitoring as described in Appendix K, as well as periodic visual inspections of project features. Periodic project evaluation reports will be Corps responsibilities. Findings of the inspections are to be documented and shared with the partner agencies.

7 Plan Implementation

The schedule for the feasibility study is documented in Table 13. After the feasibility report is approved, and a Project Partnership Agreement is executed with the non-Federal Sponsor, the PDT will initiate Plans & Specifications. The Preconstruction Engineering and Design phase is pending funding and will include refinements to the design of the Tentatively Selected Plan. This

schedule assumes that availability of funds to prepare plans and specifications and undertake construction will not be limiting.

Project construction would be completed in 1 year and commence in the winter of 2019/2020.

Table 13. Estimated Project Schedule

| Requirement | Scheduled Date |
|---|----------------|
| Submit draft Feasibility Report and Environmental Assessment to Mississippi Valley Division, U.S. Army Corps of Engineers | January 2019 |
| Submit final Feasibility Report and Environmental Assessment to Mississippi Valley Division, U.S. Army Corps of Engineers | April 2019 |
| Obtain construction approval by Mississippi Valley Division U.S. Army Corps of Engineers | May 2019 |
| Begin Plans and Specifications | May 2019 |
| Complete Plans and Specifications | August 2019 |
| Advertise for Bids | August 2019 |
| Award Contract (FY20) | September 2019 |
| Begin Construction | December 2019 |
| Complete Construction | Winter 2021 |
| Complete Adaptive Management and Monitoring (10 years) | 2030 |

8 Summary of Environmental Compliance and Public Involvement

The planning for the Bass Ponds HREP has been an interagency effort involving the St. Paul District, the USFWS, and the Minnesota DNR. Interagency meetings and site visits were held on a periodic basis throughout the study. In addition to the meetings, information and coordination took place on an as-needed basis to address specific problems, issues, and ideas.

The draft Feasibility Report and Environmental Assessment was sent to congressional interests, federal, state, and local agencies; Native American groups; special interest groups; interested citizens; and others listed in Appendix A – Correspondence and Coordination.

8.1 Environmental Laws and Regulations

This document is an integrated environmental assessment with a Clean Water Act Section 404(b)(1) Evaluation. Section 401 water quality certification was also received for project, in compliance with the Clean Water Act. The 404(b)(1) Evaluation and 401 water quality certification can be found in Appendix B – Clean Water Act Compliance.

A highlight of compliance with the major environmental laws and regulations follows and is summarized in Table 14.

The Corps, St. Paul District will need to obtain a Special Use Permit for construction activities from the Refuge. Discussions with permitting agencies have not indicated any major obstacles with the issuance of permits that would be critical for construction of the project at this time.

Archaeological and Historic Preservation Act:

The St. Paul District contacted the Shakopee Mdewakanton Sioux community in Scott County as part of the planning process. Leonard Wabasha, cultural resources director for the Shakopee Mdewakanton Sioux, participated in a site visit to the study area 20 November 2018.

The Corps also conducted two site visits of the study area in the fall of 2018 to conduct preliminary shovel testing. Cultural surveys, to include deep soil testing, will be conducted in 2019 before a determination can be made regarding the project.

Bald and Golden Eagle Act:

The Bald and Golden Eagle Act prohibits anyone from taking, possessing, or transporting an eagle, or the parts, nests, or eggs of such birds without prior authorization. Disturbing an eagle to a degree that causes, or is likely to cause injury to an eagle, decrease productivity, or cause nest abandonment are considered forms of take. Activities that directly or indirectly lead to take are prohibited without a permit.

One active bald eagle nest is located in the project area, adjacent to the proposed Fisher Lake structure. The USFWS recommends maintaining a buffer of at least 660 feet between project activities and active eagle nests. However, the location of access dredging through the Fisher Lake outlet is within the 660 feet of a nest. Alternate routes over 660 feet from the nest are not practicable. As construction is proposed in the winter months, take is avoided (eagles nest in XX and chicks typical fledge by mid-June). Assistance from USFWS staff would be used to monitor eagle behavior at this nest during construction activities.

Clean Water Act:

The Clean Water Act (CWA; 33 USC §1251 et seq.) establishes the basic structure for regulating discharges of pollutants into the waters of the United States and regulating quality standards for surface waters.

Section 404 of the CWA regulates the discharge of dredged or fill material into waters of the United States and is administered by USACE. A Section 404(b)(1) Evaluation has been prepared for the project and is available in Appendix B – Clean Water Act Compliance.

Section 401 water quality certification is required for actions that may result in a discharge of a pollutant into waters of the United States to ensure that the discharge complies with applicable water quality standards. The Minnesota Pollution Control Agency (MPCA) is the administering agency for water quality certification on the project. This area does not have a history of contamination, indicating that State water quality standards would not be violated during placement of this material.

Endangered Species Act:

There are two federally listed species that are believed or known to occur within the project area, (see Section 4.5.1). A no effect determination was made for the RPBB and a may affect, not likely to adversely affect determination was made for the NLEB. The Corps will implement the FWS 4(d) Rule streamline consultation process for NLEB. If FWS does not respond within 30 days, no further consultation is required.

Fish and Wildlife Coordination Act:

In compliance with the Fish and Wildlife Coordination Act, project plans have been coordinated with the USFWS and the MNDNR.

National Environmental Policy Act:

This document has integrated the content required of a NEPA environmental compliance document. A range of alternatives have been presented and the significance of the projects impacts have been evaluated. The document will be distributed to agencies, the public, and other interested parties to gather any comments or concerns. If no substantial effects to the environment are found during the comment period or moving forward with the project design, a Finding of No Significant Impact will be signed by the St. Paul District Commander.

Table 14: Compliance review with all applicable environmental regulations and guidelines

| Environmental Requirement | Compliance ¹ |
|---|-------------------------|
| | 1 |
| Federal Statutes | |
| Archaeological and Historic Preservation Act | TBD |
| Bald and Golden Eagle Protection Act of 1940, as amended | Full |
| Clean Air Act, as amended | Full |
| Clean Water Act, as amended | Partial |
| Coastal Zone Management Act, as amended | N/A |
| Endangered Species Act of 1973, as amended | Partial |
| Federal Water Project Recreation Act, as amended | Full |
| Fish and Wildlife Coordination Act, as amended | Full |
| Land and Water Conservation Fund Act of 1965, as amended | Full |
| Migratory Bird Treaty Act of 1918, as amended | Full |
| National Environmental Policy Act of 1969, as amended | Full |
| National Historic Preservation Act of 1966, as amended | TBD |
| National Wildlife Refuge Administration Act of 1966 | Full |
| Noise Pollution and Abatement Act of 1972 | Full |
| Watershed Protection and Flood Prevention Act | N/A |
| Wild and Scenic Rivers Act of 1968, as amended | N/A |
| Farmland Protection Policy Act of 1981 | N/A |
| Executive Orders, Memoranda | |
| Floodplain Management (E.O. 11988) | Full |
| Safeguarding the Nation from the Impacts of Invasive Species (E.O. 13112) | Full |
| Protection and Enhancement of Environmental Quality (E.O. 11514) | Full |
| Protection and Enhancement of the Cultural Environment (E.O. 11593) | Full |
| Protection of Wetlands (E.O. 11990) | Full |
| Analysis of Impacts on Prime and Unique Farmland (CEQ Memorandum, 30 August 1976) ¹ The compliance categories used in this table were assigned according to the following definitions: | Full |

The compliance categories used in this table were assigned according to the following definitions:

a. Full - All requirements of the statute, E.O., or other policy and related regulations have been met for the current stage of planning.

b. Partial - Some requirements of the statute, E.O., or other policy and related regulations remain to be met for the current stage of planning.

c. Noncompliance (NC) - Violation of a requirement of the statute, E.O., or other policy and related regulations.

d. Not Applicable (N/A) - Statute, E.O., or other policy and related regulations not applicable for the current stage of planning. ² 401 water quality certification required.

³ Full compliance to be achieved with the District Engineer's signing of the Finding of No Significant Impact.

8.2 Coordination, Public Views, and Comments

USACE distributed a Communication Flyer to potentially interested stakeholders and agencies in the summer of 2018 regarding the beginning of a feasibility study in the area (a copy can be viewed in Appendix A – Correspondence and Coordination).

The U.S. Fish and Wildlife Service, the project sponsor, supports the Tentatively Selected Plan. Letters of support for the project can be found in Appendix A – Correspondence and Coordination.

After concurrence on a Tentatively Selected Plan, an updated flyer will be distributed with the details of the TSP. A poster will also be displayed at the USFWS Visitor Center in Bloomington.

USACE will release the draft feasibility report and integrated environmental assessment for the project for public review in January 2019.

9 Recommendation

The Tentatively Selected Plan is Alternative 11, which includes one double bay stoplog structure (Blue Lake), five single bay stoplog structures (Interlake, Fisher Lake, Rice Lake, Secondary Outlet, and Contintental Grain Marsh), a plug at Continental Grain Marsh, and access dredging and construction road improvements to each structure.

Because the project is located on national wildlife refuge lands, project costs would be 100percent federal in accordance with Section 906(e) of Public Law 99-662, 33 USC § 2283(e). The estimated project first cost at current price levels is \$5,129,000 (including sunk general design costs). Upon completion, the USFWS would be responsible for Operation, Maintenance, Repair, Rehabilitation, and Replacement at an estimated annual cost of \$18,200. The Tentatively Selected Plan also includes monitoring and adaptive management which could total up to \$107,000, for which the Corps would be responsible. Total average annual project costs amount to \$187,000.

The expected outputs of the Tentatively Selected Plan include the enhancement of 2,000 acres of lake and wetland habitat. The Tentatively Selected Plan will contribute 283 average annual habitat units for fish and wildlife over the 50-year period of analysis to the National Environmental Quality Account at an average annual cost of \$772 per average annual habitat unit.

I have weighed the accomplishments to be obtained from the Bass Ponds, Marsh, and Wetland Project against the cost and have considered the alternatives, impacts, and scope of the proposed project. Therefore, I recommend that the Bass Ponds, Marsh, and Wetland Project for habitat restoration and enhancement in the Minnesota Valley National Wildlife Refuge be approved for construction.

The recommendations contained herein reflect the information available at this time and current department policies governing formulation of individual projects under the continuing authorities Upper Mississippi River Restoration Program. They do not reflect program and budgeting priorities inherent in the formulation of a national Civil Works continuing authorities program nor the perspective of higher review levels within the Executive Branch.

Samuel L. Calkins Colonel, Corps of Engineers District Commander

10

Finding of No Significant Impact

11

This Page Intentionally Left Blank

12

13 Literature Cited

Devendorf, R.D. 2013. A Dabbling Duck Migration Model for the Upper Mississippi River. U.S. Army Corps of Engineers, St. Paul District.

EPA (U.S. Environmental Protection Agency). 2015. Inventory of U.S. Greenhouse Gas Emissions and Sinks: 1990-2013. U.S. Environmental Protection Agency, Office of Atmospheric Programs, Washington, DC.

EPA (U.S. Environmental Protection Agency). 2018. Minnesota Nonattainment/Maintenance Status of Each County by Year for All Criteria Pollutants. https://www3.epa.gov/airquality/greenbook/anayo_mn.html. Accessed November 15, 2018.

Lower Minnesota River Watershed District. 2018. Draft Watershed Management Plan.

MPCA (Minnesota Pollution Control Agency). 2011. Revisiting the Minnesota River Assessment Project. An Evaluation of Fish and Invertebrate Community Progress. https://www.pca.state.mn.us/sites/default/files/Irwq-s-2sy11.pdf.

MPCA (Minnesota Pollution Control Agency). 2017. Lower Minnesota River Watershed Monitoring and Assessment Report. https://www.pca.state.mn.us/sites/default/files/wq-ws3-07020012b.pdf.

USACE (U.S. Army Corps of Engineers). 1987. Corps of Engineers Wetland Delineation Manual. Technical Report Y-87-1, U.S. Army Engineer Waterways Experiment Station, Vicksburg, MS.

USACE (U.S. Army Corps of Engineers). 2000. Planning Guidance Notebook, ER1105-2-100.

USACE (U.S. Army Corps of Engineers). 2004. Long Meadow Lake Habitat Rehabilitation and Enhancement Project. Definite Project Report and Integrated Environmental Assessment (SP-26).

https://www.mvr.usace.army.mil/Portals/48/docs/Environmental/EMP/HREP/MVP/LongMeadow Lake/LongMeadowLakeappend.pdf

USACE (U.S. Army Corps of Engineers). 2012a. Rice Lake Habitat Rehabilitation and Enhancement Project, Project Evaluation Report. Environmental Management Program for the Upper Mississippi River System.

https://www.mvr.usace.army.mil/Portals/48/docs/Environmental/EMP/HREP/MVP/RiceLakeMN/ RiceLakeMN_PER_2012.pdf.

USACE (U.S. Army Corps of Engineers). 2012b. Environmental Design Handbook. Chapter 5. Localized Water Level Management. Upper Mississippi River Restoration Environmental Management Program.

USACE (U.S. Army Corps of Engineers). 2018. U. S. Army Corps of Engineers. U.S. Army Corps of Engineers Climate Hydrology Assessment (ECB 2018-14). Climate Preparedness and Resilience Community of Practice. Washington, D.C, 2018.

USFWS (U.S. Fish and Wildlife Service). 1980. Habitat Evaluatioin Procedures (HEP). https://www.fws.gov/policy/ESMindex.html.

USFWS (U.S. Fish and Wildlife Service). 2018a. Townships Containing Documented Northern Long-eared Bat (NLEB) Maternity Roost Trees and/or Hibernacula in Minnesota. Updated 1 April 2018. Online at:

http://files.dnr.state.mn.us/eco/ereview/minnesota_nleb_township_list_and_map.pdf (Accessed 17 September 2018).

USFWS (U.S. Fish and Wildlife Service). 2018b. Rusty Patched Bumble Bee Map. Online at: https://www.fws.gov/midwest/endangered/insects/rpbb/rpbbmap.html (Accessed 17 September 2018).

USFWS (U.S. Fish and Wildlife Service). 2018b. Information for Planning and Consultation. Online at: https://ecos.fws.gov/ipac/. Accessed November 21, 2018.

Water Resource Council. 1983. Economic and Environmental Principles and Guidelines for Water and Related Land Resources Implementation Studies.